


Produced by the United States Geological Survey

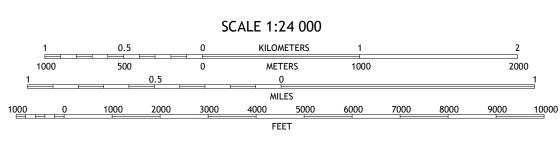
32.8750°

-101.5000°

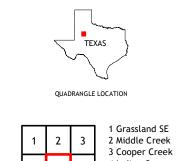


KB

Grid Zone Designation 14S



72



ADJOINING QUADRANGLES

4 Indian Canyon NE 5 Gail NE

6 Holloway Canyon 7 Gail 8 Fivemile Creek



²77^{000m}E

32.8750° -101.3750°