
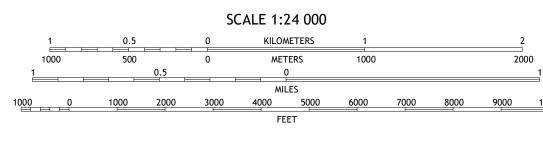


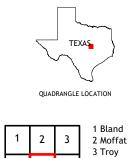
Imagery.... Roads..... Names..... Hydrography..... Boundaries... ..FWS National Wetlands Inventory Not Available



Grid Zone Designati 14R



CONTOUR INTERVAL 10 FEET NORTH AMERICAN VERTICAL DATUM OF 1988 This map was produced to conform with the National Geospatial Program US Topo Product Standard.



ADJOINING QUADRANGLES

4 Nolanville 5 Temple

8 Little River

6 Salado 7 Holland



