

Produced by the United States Geological Survey

generalized for this map scale. Private lands within government reservations may not be shown. Obtain permission before


North American Datum of 1983 (NAD83) World Geodetic System of 1984 (WGS84). Projection and 1 000-meter grid:Universal Transverse Mercator, Zone 13R

This map is not a legal document. Boundaries may be

entering private lands.

Imagery.... Roads..... Names.....

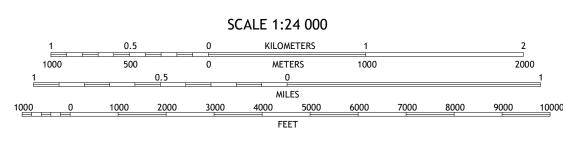
Boundaries....

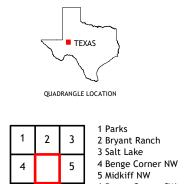


GR KA

102°W

Grid Zone Designation
13R 14R





ADJOINING QUADRANGLES

6 Benge Corner SW 7 Benge Corner SE 8 Midkiff SW

