


-97.6250° 28.6250°

Produced by the United States Geological Survey
North American Datum of 1983 (NAD83)
World Geodetic System of 1984 (WGS84). Projection and
1 000-meter grid:Universal Transverse Mercator, Zone 14R
This map is not a legal document. Boundaries may be
generalized for this map scale. Private lands within government
reservations may not be shown. Obtain permission before entering private lands. Imagery.... Roads..... Names..... Hydrography..... Contours.... Boundaries..... ..FWS National Wetlands Inventory Not Available

 28.6250°

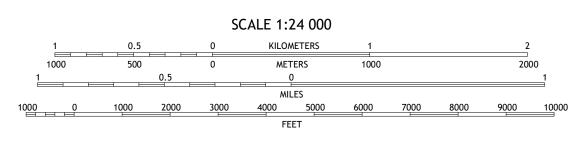
-97.7500°

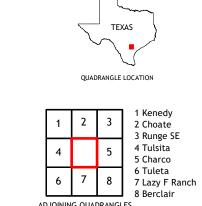


PS

Grid Zone Designation
14R

26





ADJOINING QUADRANGLES

