



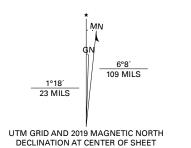
Produced by the United States Geological Survey
North American Datum of 1983 (NAD83)
World Geodetic System of 1984 (WGS84). Projection and
1 000-meter grid:Universal Transverse Mercator, Zone 13R

This map is not a legal document. Boundaries may be generalized for this map scale. Private lands within government reservations may not be shown. Obtain permission before

entering private lands.

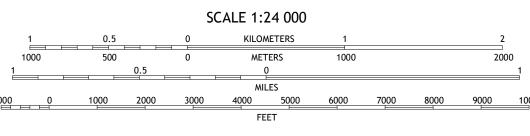
Hydrography..... Contours.... Boundaries....


Imagery.... Roads..... Names.....



GP

Grid Zone Designatio 13R







ROAD CLASSIFICATION

US Route

Secondary Hwy

Ramp

Local Road

State Route

4WD