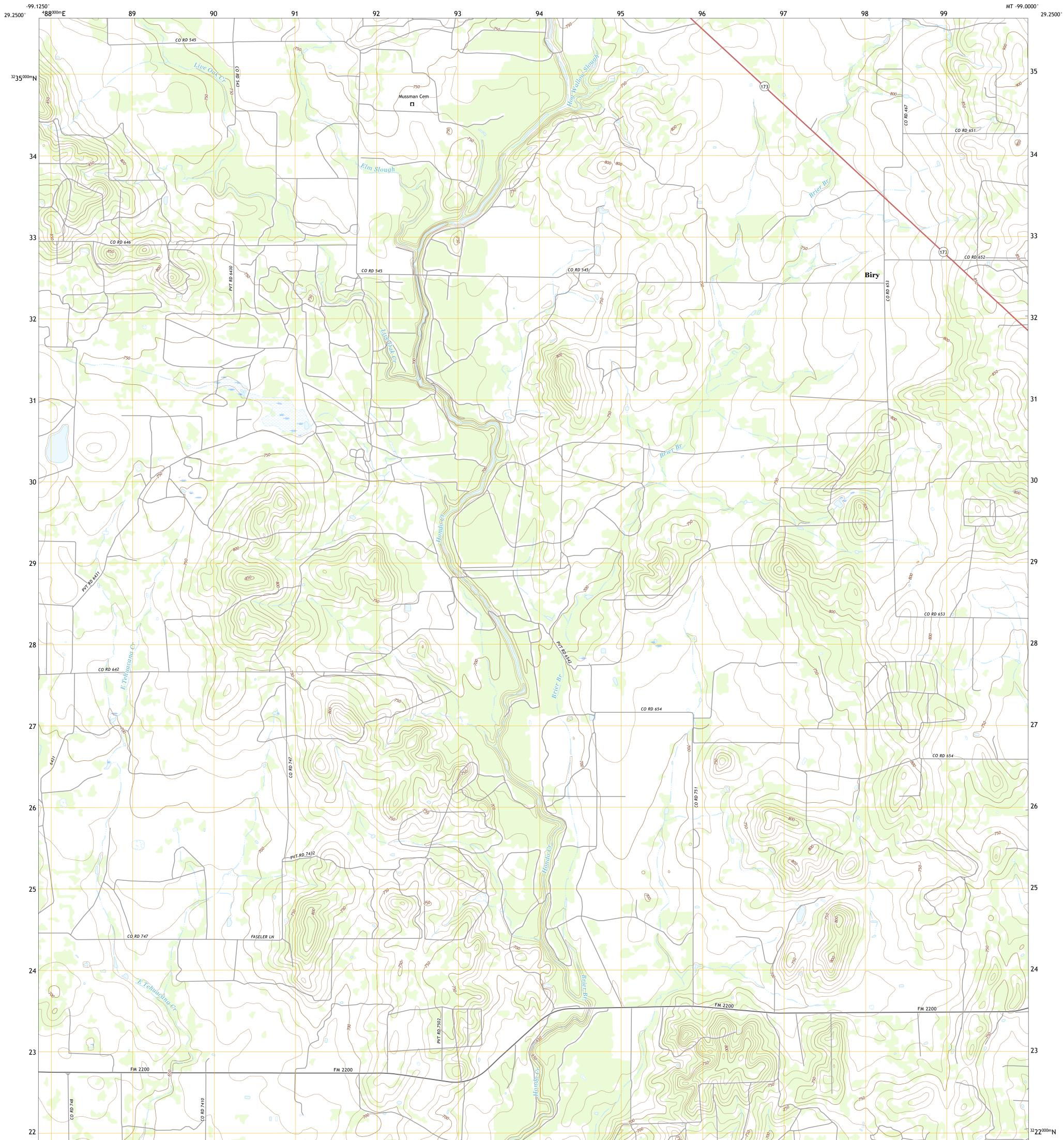
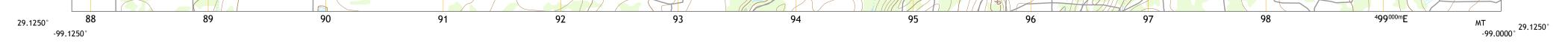


U.S. DEPARTMENT OF THE INTERIOR U.S. GEOLOGICAL SURVEY



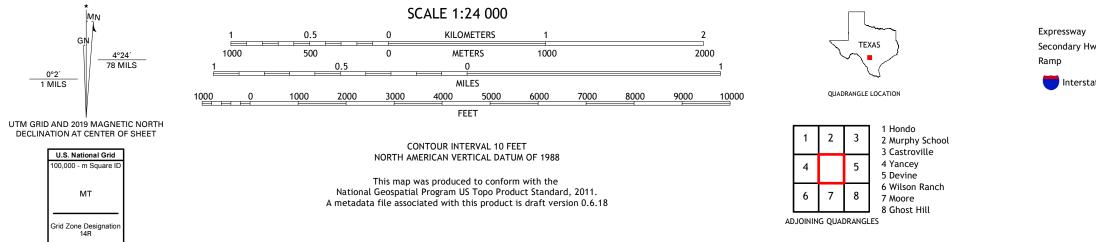
BIRY QUADRANGLE TEXAS - MEDINA COUNTY 7.5-MINUTE SERIES





Produced by the United States Geological Survey North American Datum of 1983 (NAD83) World Geodetic System of 1984 (WGS84). Projection and 1 000-meter grid:Universal Transverse Mercator, Zone 14R This map is not a legal document. Boundaries may be generalized for this map scale. Private lands within government reservations may not be shown. Obtain permission before entering private lands.

ImageryNAIP, September 2016 - November 2016RoadsU.S. Census Bureau, 2015NamesGNIS, 1979 - 2018HydrographyDataset, 2002 - 2018ContoursNational Hydrography Dataset, 2003 - 2004BoundariesMultiple sources; see metadata file 2016 - 2017WetlandsInventory 1983





BIRY, TX

2019

