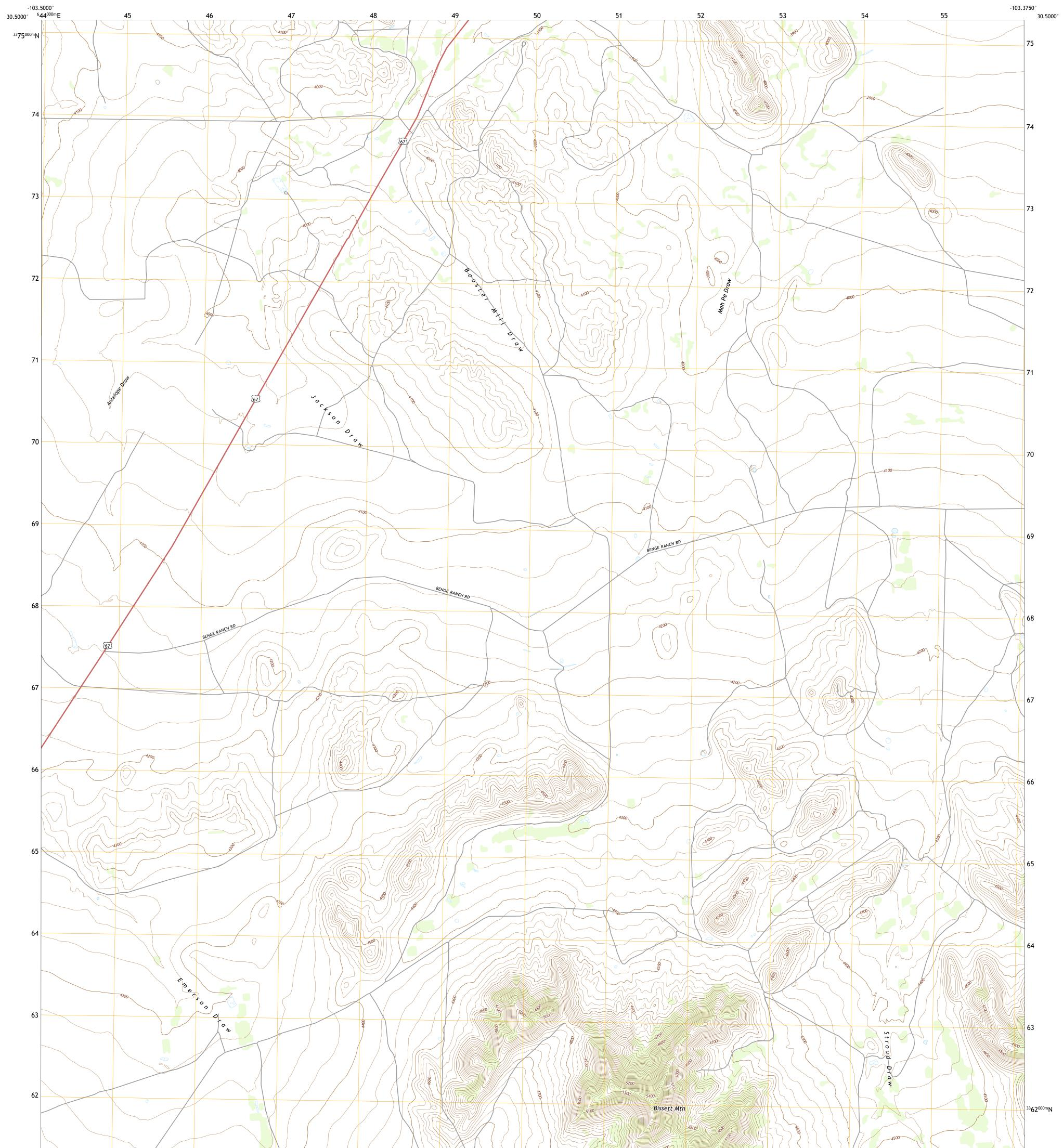
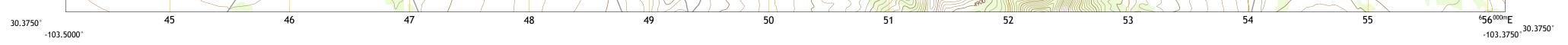


U.S. DEPARTMENT OF THE INTERIOR U.S. GEOLOGICAL SURVEY



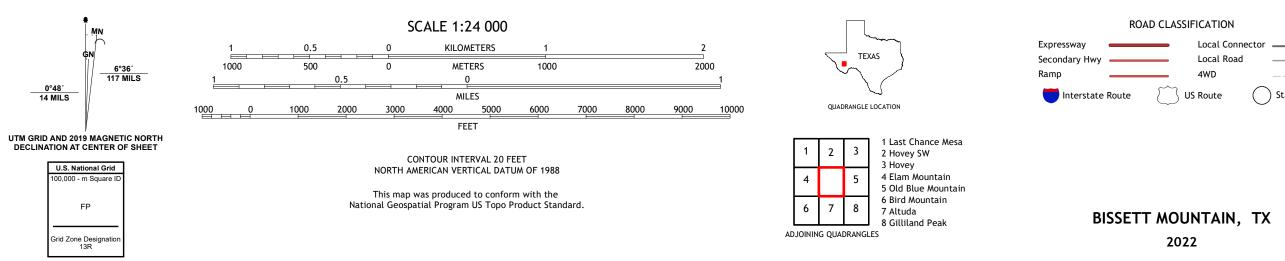






Produced by the United States Geological Survey North American Datum of 1983 (NAD83) World Geodetic System of 1984 (WGS84). Projection and 1 000-meter grid:Universal Transverse Mercator, Zone 13R This map is not a legal document. Boundaries may be generalized for this map scale. Private lands within government reservations may not be shown. Obtain permission before entering private lands.

Imagery.NAIP, September 2016 - November 2016Roads.U.S. Census Bureau, 2015 - 2016Names.GNIS, 1979 - 2016Hydrography.National Hydrography Dataset, 2002 - 2018Contours.National Elevation Dataset, 2020Boundaries.Multiple sources; see metadata file 2019 - 2021Wetlands.FWS National Wetlands Inventory Not Available





State Route