

Grid Zone Designation

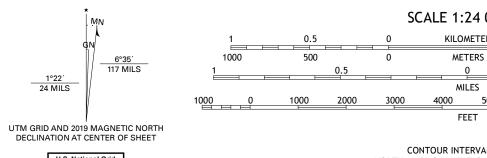
Produced by the United States Geological Survey

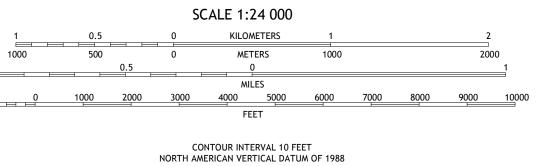
entering private lands.

Hydrography..... Contours....

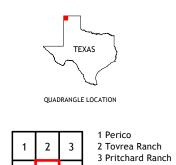
Imagery.... Roads..... Names.....

Boundaries...





This map was produced to conform with the National Geospatial Program US Topo Product Standard, 2011. A metadata file associated with this product is draft version 0.6.18



ADJOINING QUADRANGLES

4 Wharton Ranch 5 Bolin NE

6 Wells Ranch 7 Canyon School 8 Dalhart West

