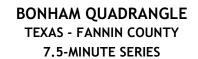
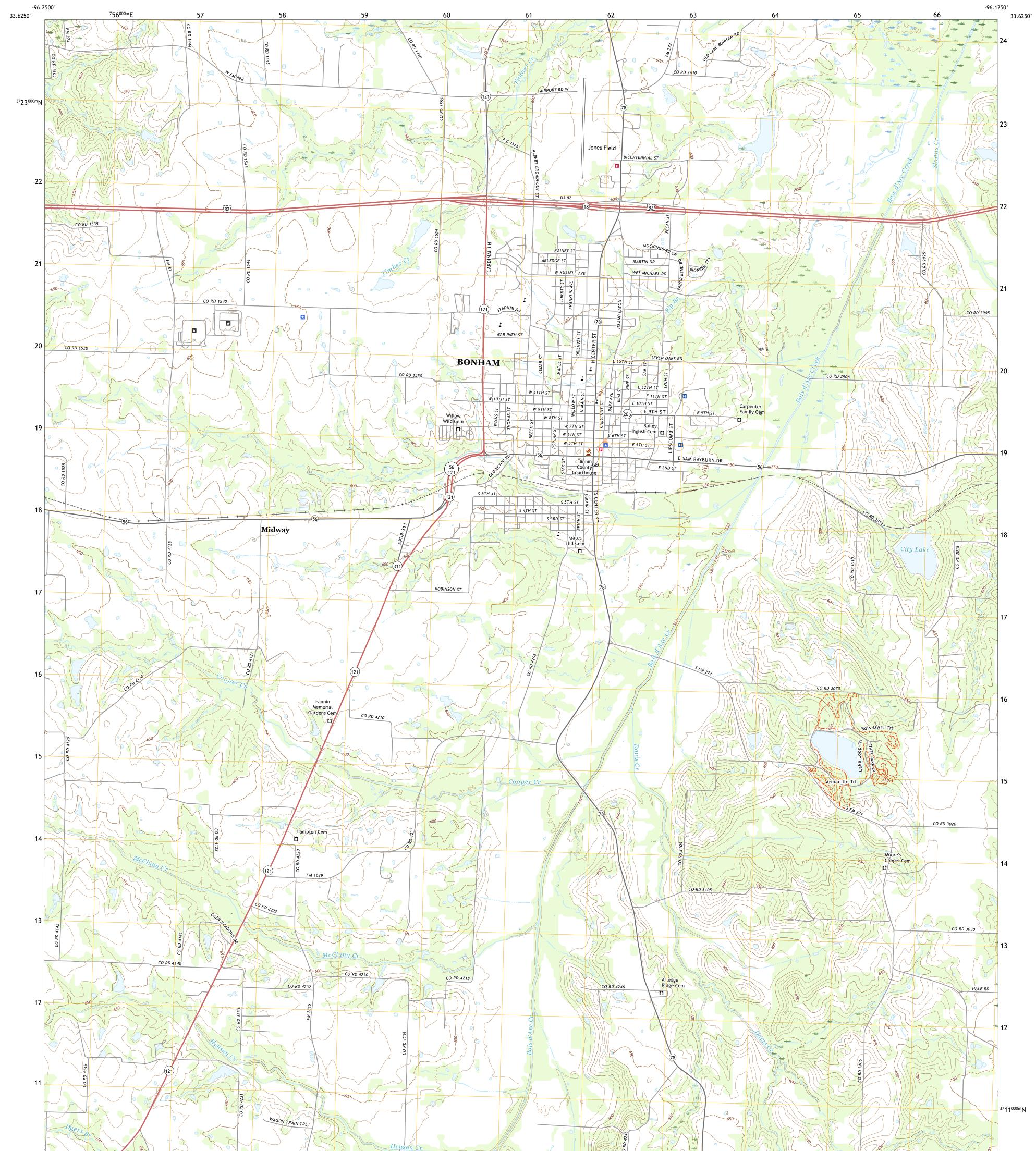


U.S. DEPARTMENT OF THE INTERIOR U.S. GEOLOGICAL SURVEY



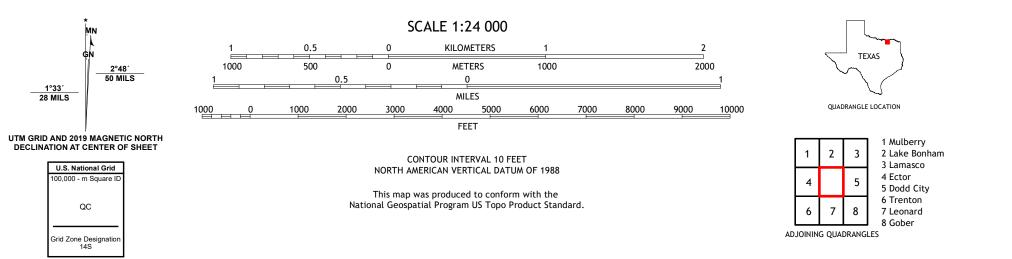






Produced by the United States Geological Survey North American Datum of 1983 (NAD83) World Geodetic System of 1984 (WGS84). Projection and 1 000-meter grid:Universal Transverse Mercator, Zone 145 This map is not a legal document. Boundaries may be generalized for this map scale. Private lands within government reservations may not be shown. Obtain permission before entering private lands.

Imagery......NAIP, September 2016 - November 2016Roads......U.S. Census Bureau, 2015 - 2018Names......GNIS, 1979 - 2022Hydrography.....National Hydrography Dataset, 2002 - 2018Contours.....National Elevation Dataset, 2019Boundaries....Multiple sources; see metadata file 2019 - 2021Wetlands.....FWS National Wetlands Inventory Not Available





BONHAM, TX

2022

