

Produced by the United States Geological Survey
North American Datum of 1983 (NAD83)
World Geodetic System of 1984 (WGS84). Projection and
1 000-meter grid:Universal Transverse Mercator, Zone 14S\14R

This map is not a legal document. Boundaries may be generalized for this map scale. Private lands within government reservations may not be shown. Obtain permission before

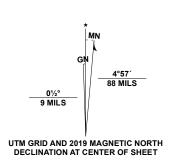
entering private lands.

Hydrography......

Imagery.... Roads..... Names.....

Boundaries...

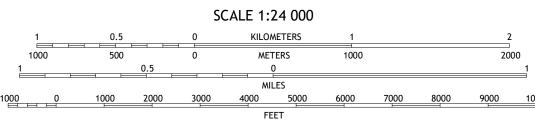
Wetlands...

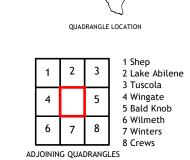


U.S. National Grid

Grid Zone Designa

14S 14R 32°N





ROAD CLASSIFICATION

US Route

Secondary Hwy -

Interstate Route

Ramp

Local Connector ——

State Route

Local Road

4WD