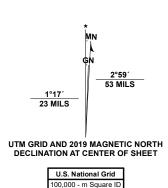
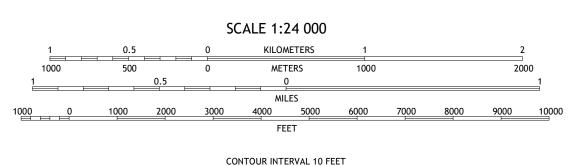


-96.5000°



QU

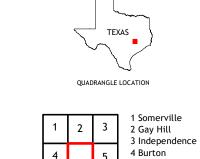
Grid Zone Designati 14R



NORTH AMERICAN VERTICAL DATUM OF 1988

This map was produced to conform with the

National Geospatial Program US Topo Product Standard.



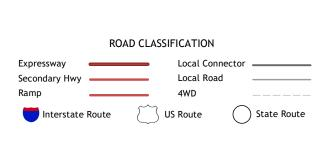
ADJOINING QUADRANGLES

5 Chappell Hill

6 Greenvine

8 Kenney

7 8 6 Greenvine 7 Welcome



30.2500°