




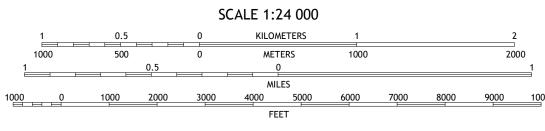
Produced by the United States Geological Survey

This map is not a legal document. Boundaries may be generalized for this map scale. Private lands within government reservations may not be shown. Obtain permission before

North American Datum of 1983 (NAD83) World Geodetic System of 1984 (WGS84). Projection and 1 000-meter grid:Universal Transverse Mercator, Zone 14R

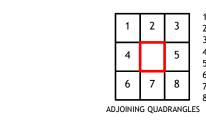


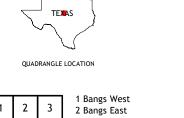
Grid Zone Designation



CONTOUR INTERVAL 10 FEET NORTH AMERICAN VERTICAL DATUM OF 1988

This map was produced to conform with the National Geospatial Program US Topo Product Standard, 2011. A metadata file associated with this product is draft version 0.6.18





3 Brownwood 4 Trickham

6 Mercury 7 Elm Grove

8 Bowser

5 Indian Creek

ROAD CLASSIFICATION

US Route

Secondary Hwy

Interstate Route

Ramp

Local Connector ——

State Route

Local Road

4WD