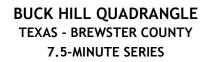
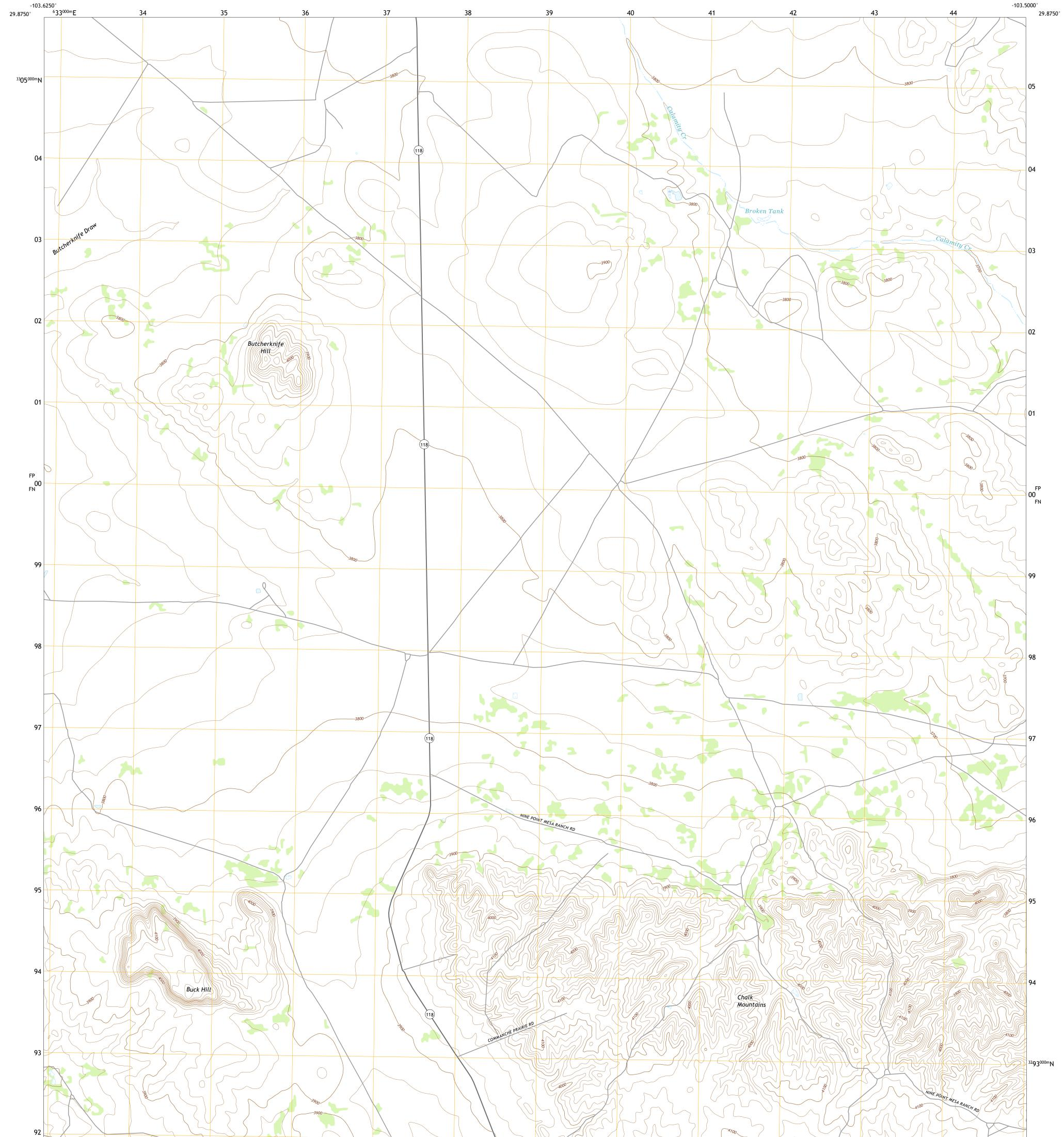
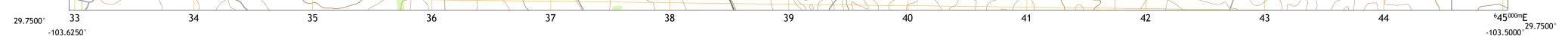


The National Map US Topo








Produced by the United States Geological Survey North American Datum of 1983 (NAD83) World Geodetic System of 1984 (WGS84). Projection and 1 000-meter grid:Universal Transverse Mercator, Zone 13R This map is not a legal document. Boundaries may be generalized for this map scale. Private lands within government reservations may not be shown. Obtain permission before entering private lands.

Imagery.... Roads..... Names..... Hydrography..... Contours.... Boundaries... ..FWS National 1985 Wetlands... Wetlands Inventory



NSN. 7643016395261 NGA REF NO. USGSX24K5872

State Route