


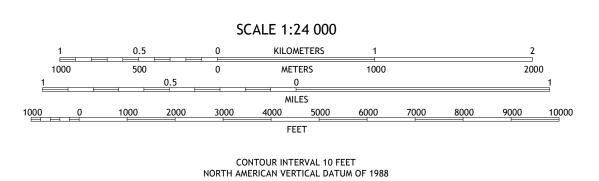
01

32.6250°

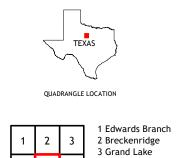
-99.0000°



Grid Zone Designation 14S



This map was produced to conform with the National Geospatial Program US Topo Product Standard, 2011. A metadata file associated with this product is draft version 0.6.18



ADJOINING QUADRANGLES

4 Eolian 5 Necessity

6 Indian Knoll 7 Harpersville

8 Wayland



⁵11^{000m}E

-98.8750° 32.6250°