


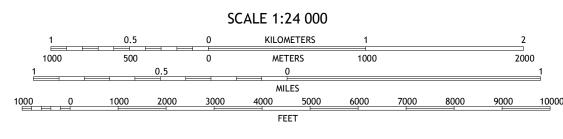
Imagery.... Roads..... Names.....

..FWS National Wetlands Inventory Not Available

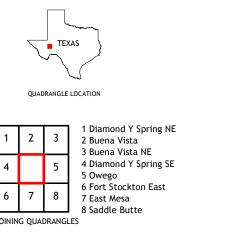


GΩ

Grid Zone Designation



CONTOUR INTERVAL 10 FEET NORTH AMERICAN VERTICAL DATUM OF 1988 This map was produced to conform with the National Geospatial Program US Topo Product Standard, 2011. A metadata file associated with this product is draft version 0.6.18



ADJOINING QUADRANGLES



