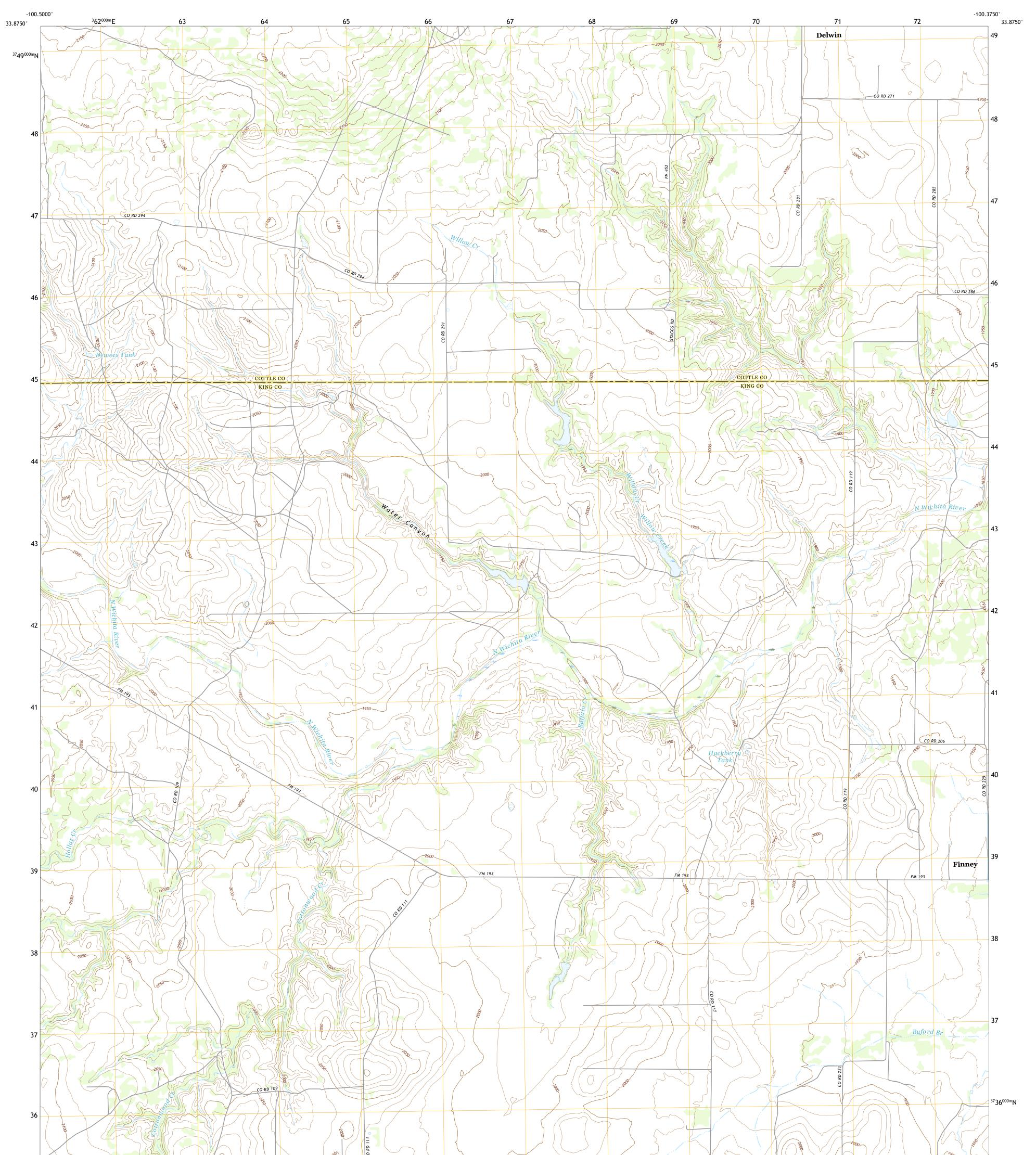


U.S. DEPARTMENT OF THE INTERIOR U.S. GEOLOGICAL SURVEY




BUFFALO CREEK QUADRANGLE TEXAS 7.5-MINUTE SERIES

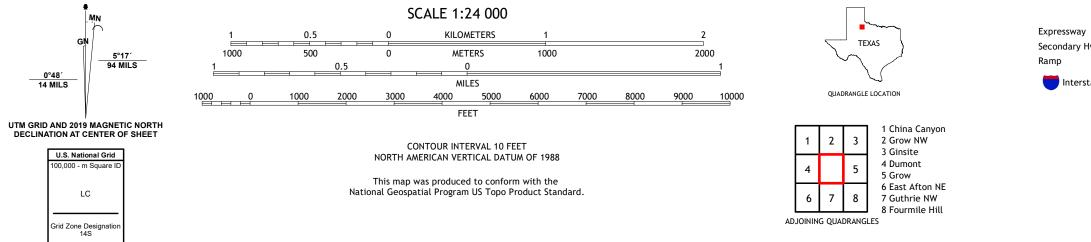




Produced by the United States Geological Survey North American Datum of 1983 (NAD83) World Geodetic System of 1984 (WGS84). Projection and 1 000-meter grid:Universal Transverse Mercator, Zone 14S This map is not a legal document. Boundaries may be generalized for this map scale. Private lands within government reservations may not be shown. Obtain permission before entering private lands.



0°48′ 14 MILS





BUFFALO CREEK, TX

2022

