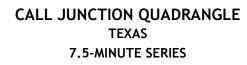
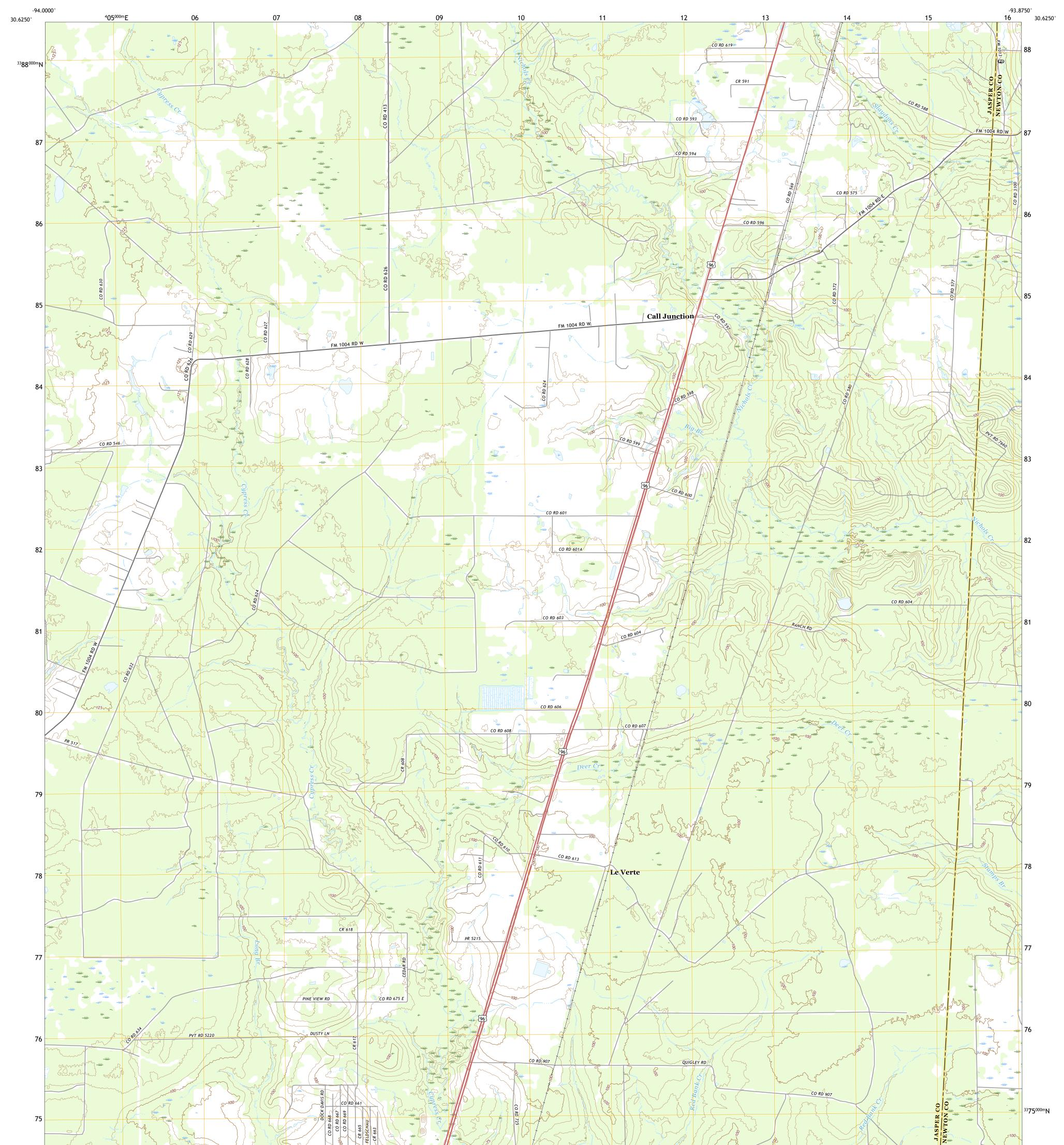


## The National Map US Topo

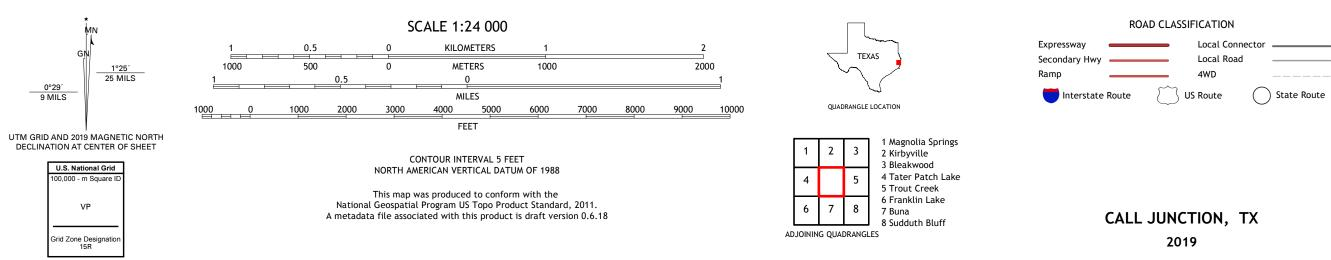






Produced by the United States Geological Survey North American Datum of 1983 (NAD83) World Geodetic System of 1984 (WGS84). Projection and 1 000-meter grid:Universal Transverse Mercator, Zone 15R This map is not a legal document. Boundaries may be generalized for this map scale. Private lands within government reservations may not be shown. Obtain permission before entering private lands.

.....NAIP, September 2016 - November 2016 U.S. Census Bureau, 2015 ......GNIS, 1979 - 2018 ......National Hydrography Dataset, 2003 - 2018 .....National Elevation Dataset, 2018 .....Multiple sources; see metadata file 2016 - 2017 Imagery... Roads..... Names..... Hydrography...... Contours..... Boundaries... ..FWS National Wetlands Inventory 1982 - 1993 Wetlands...



NSN. 7643016395351 NGA REF NO. USGSX24K6762

\_\_\_\_