


30.7500°

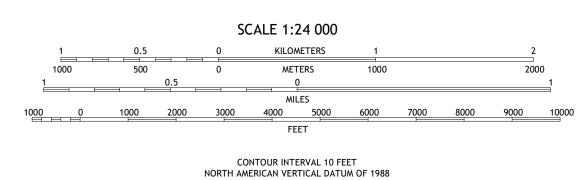
-97.0000°



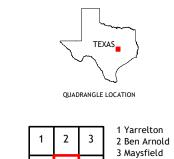
PV

Grid Zone Designati 14R

QV



This map was produced to conform with the National Geospatial Program US Topo Product Standard.



ADJOINING QUADRANGLES

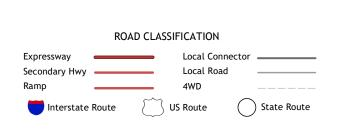
4 Pettibone 5 Hanover

8 Milano

6 Rockdale West 7 Rockdale East

<sub>PV</sub> 00 <sub>QV</sub>

99



<sup>7</sup>03<sup>000m</sup>E

-96.8750° 30.7500°