


..FWS National Wetlands Inventory Not Available

Wetlands...

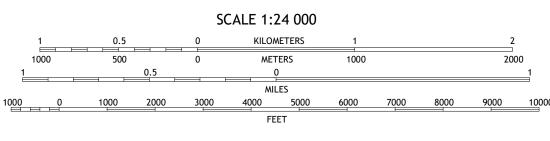
29.7500°



LU

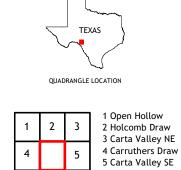
LT

Grid Zone Designation 14R



CONTOUR INTERVAL 20 FEET NORTH AMERICAN VERTICAL DATUM OF 1988

This map was produced to conform with the National Geospatial Program US Topo Product Standard.



ADJOINING QUADRANGLES

6 Miers Ranch 7 Flat Rock Creek NW 8 Flat Rock Creek North