


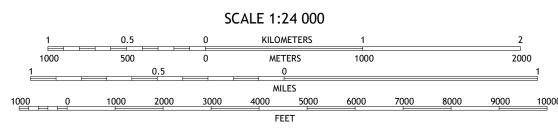
Produced by the United States Geological Survey



MS

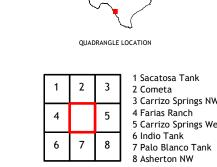
LS

Grid Zone Designation



CONTOUR INTERVAL 10 FEET NORTH AMERICAN VERTICAL DATUM OF 1988

This map was produced to conform with the National Geospatial Program US Topo Product Standard, 2011. A metadata file associated with this product is draft version 0.6.18



ADJOINING QUADRANGLES

ROAD CLASSIFICATION

US Route

4WD

Secondary Hwy

Interstate Route

Ramp

Local Connector ——