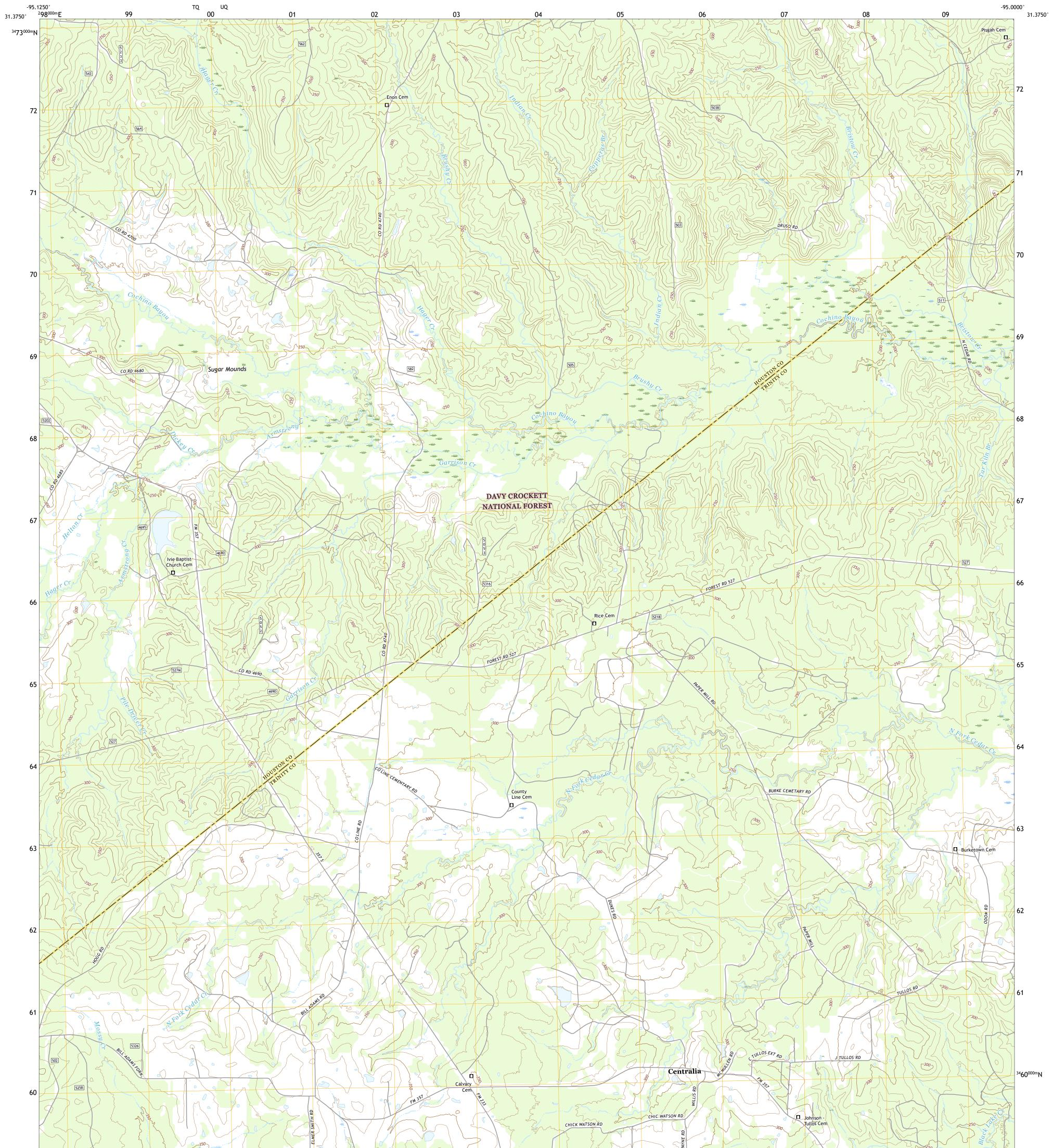




ULST SPACE

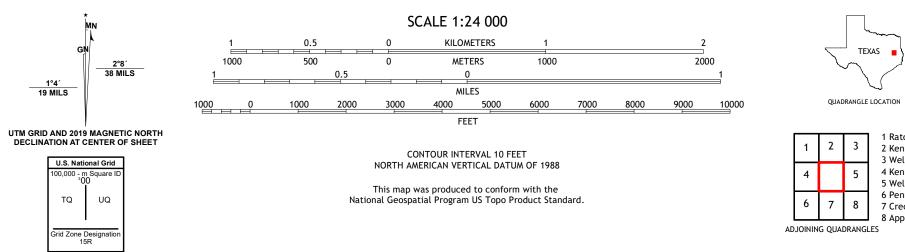
CENTRALIA QUADRANGLE TEXAS 7.5-MINUTE SERIES



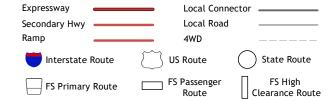


Produced by the United States Geological Survey North American Datum of 1983 (NAD83) World Geodetic System of 1984 (WGS84). Projection and 1 000-meter grid:Universal Transverse Mercator, Zone 15R This map is not a legal document. Boundaries may be generalized for this map scale. Private lands within government reservations may not be shown. Obtain permission before entering private lands.

Imagery......NAIP, September 2016 - November 2016 Roads......NAIP, September 2016 - November 2016 Roads within US Forest Service Lands.......FSTopo Data with limited Forest Service updates, 2012 Names.....GNIS, 1979 - 2022 Hydrography.....National Hydrography Dataset, 2003 - 2018 Contours.....National Elevation Dataset, 2018 Boundaries.....Multiple sources; see metadata file 2017 - 2021 Wetlands.....FWS National Wetlands Inventory Not Available



ROAD CLASSIFICATION



TEXAS

1 Ratcliff

3 Wells

4 Kennard

5 Wells SW

6 Pennington 7 Crecy

8 Apple Springs

2 Kennard NE

Check with local Forest Service unit for current travel conditions and restrictions.



2022

NSN. 7 6 4 3 0 1 6 3 9 5 4 7 7 NGA REF NO.U S G S X 2 4 K 6 9 6 0 0