

402^{000m}E

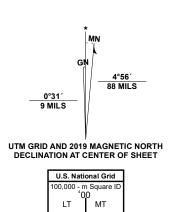
91

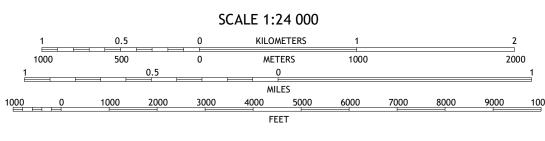
28.8750°

-100.1250°

93

Wetlands Inventory Not Available

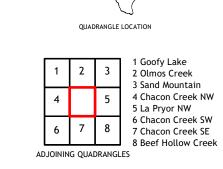




CONTOUR INTERVAL 10 FEET NORTH AMERICAN VERTICAL DATUM OF 1988

This map was produced to conform with the National Geospatial Program US Topo Product Standard.

97



99

LS 00 MS