


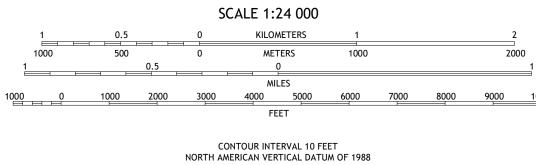
..FWS National Wetlands Inventory Not Available



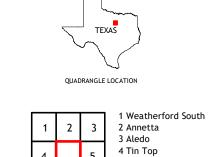
РВ

PA

Grid Zone Designation 14S



This map was produced to conform with the National Geospatial Program US Topo Product Standard.



ADJOINING QUADRANGLES

5 Cresson

6 Granbury 7 Acton

8 Godley

