



Grid Zone Designation

Produced by the United States Geological Survey

This map is not a legal document. Boundaries may be generalized for this map scale. Private lands within government reservations may not be shown. Obtain permission before

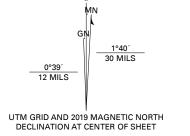
..FWS National Wetlands Inventory 1989 - 1993

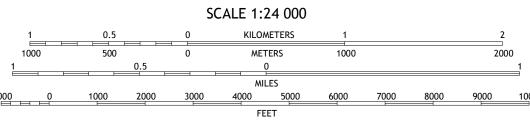
North American Datum of 1983 (NAD83) World Geodetic System of 1984 (WGS84). Projection and 1 000-meter grid:Universal Transverse Mercator, Zone 15R

entering private lands.

Hydrography..... Contours.... Boundaries....

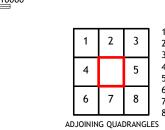
Imagery.... Roads..... Names.....

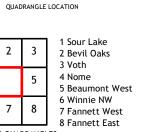




CONTOUR INTERVAL 10 FEET NORTH AMERICAN VERTICAL DATUM OF 1988

This map was produced to conform with the National Geospatial Program US Topo Product Standard, 2011. A metadata file associated with this product is draft version 0.6.18





ROAD CLASSIFICATION

Local Connector \_\_\_\_\_