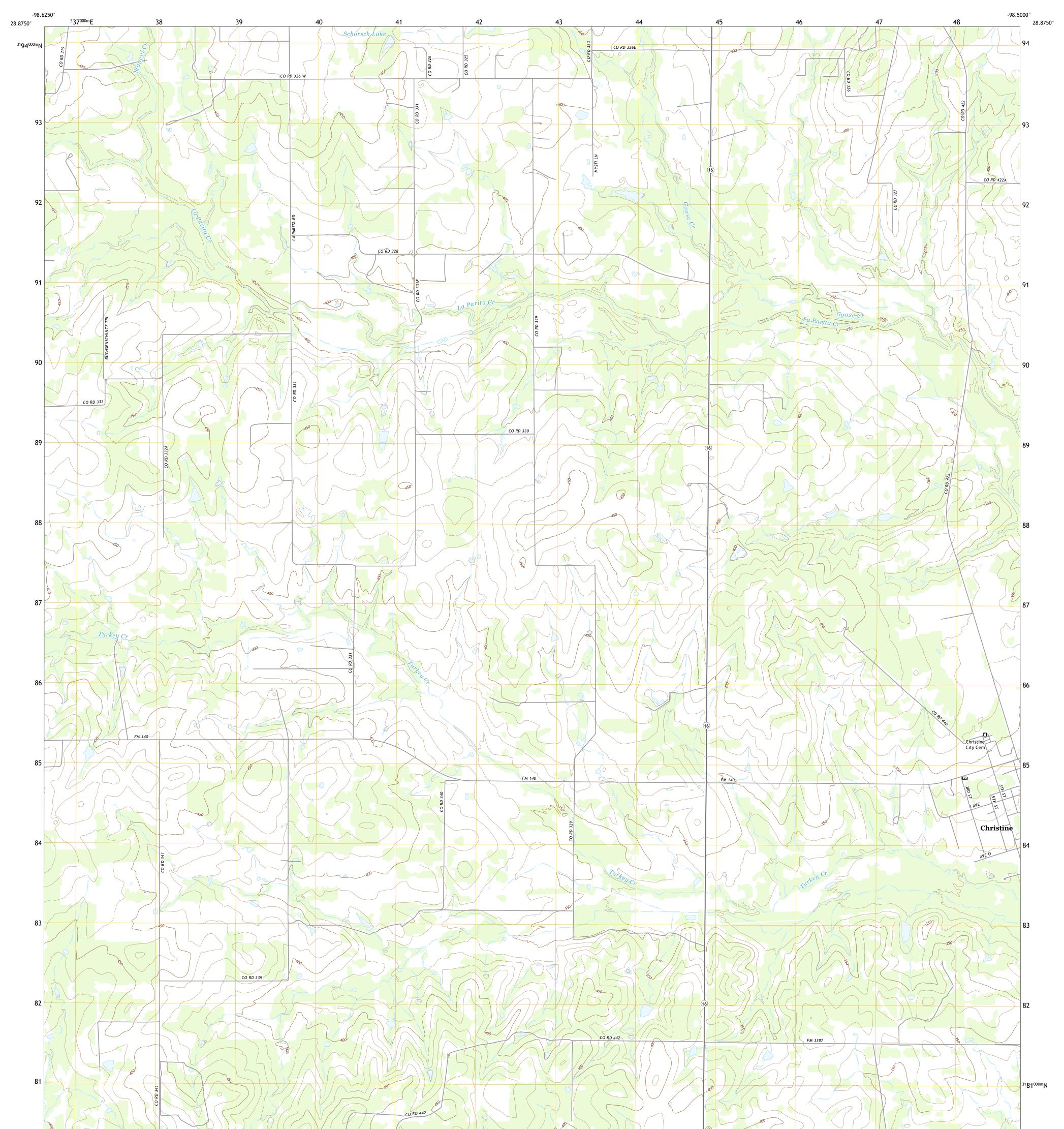


U.S. DEPARTMENT OF THE INTERIOR U.S. GEOLOGICAL SURVEY



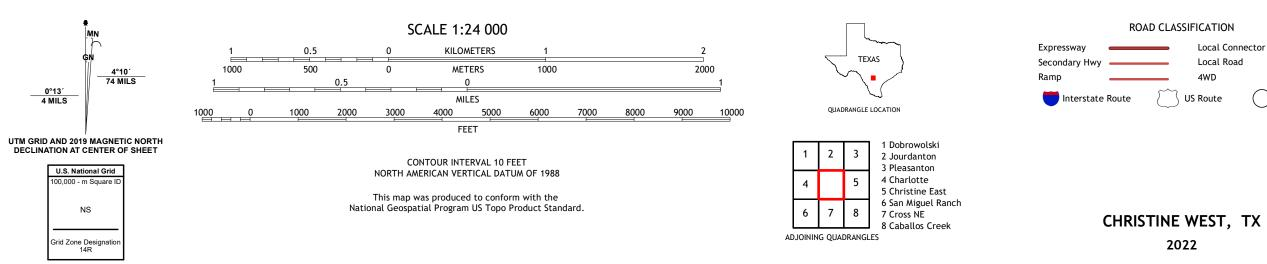
CHRISTINE WEST QUADRANGLE TEXAS - ATASCOSA COUNTY 7.5-MINUTE SERIES






Produced by the United States Geological Survey North American Datum of 1983 (NAD83) World Geodetic System of 1984 (WGS84). Projection and 1 000-meter grid:Universal Transverse Mercator, Zone 14R This map is not a legal document. Boundaries may be generalized for this map scale. Private lands within government reservations may not be shown. Obtain permission before entering private lands.

Imagery.... Roads..... Names..... Hydrography..... Contours..... Boundaries.....Mu ..FWS National Wetlands Inventory Not Available Wetlands...





Local Connector 🛛 🗕

_

State Route

Local Road

4WD