


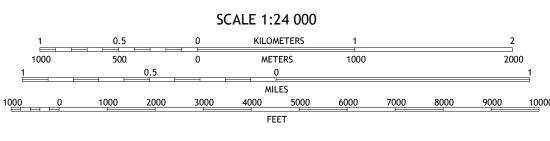


..FWS National Wetlands Inventory 2004 - 2006

Produced by the United States Geological Survey

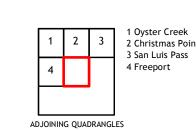


TM Grid Zone Designatio 15R



CONTOURS NOT PRESENT BECAUSE AVAILABLE ELEVATION DATA DO NOT MEET ACCURACY REQUIREMENTS

This map was produced to conform with the National Geospatial Program US Topo Product Standard, 2011. A metadata file associated with this product is draft version 0.6.18



ROAD CLASSIFICATION

US Route

Secondary Hwy -

Interstate Route

Ramp

Local Connector ————

State Route

Local Road

4WD