


⁵61^{000m}E

-98.3750° 28.0000°




51

28.0000°

-98.5000°

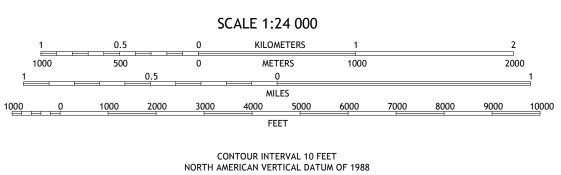
52



NR

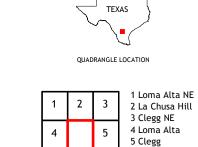
Grid Zone Designation 14R

53



This map was produced to conform with the National Geospatial Program US Topo Product Standard, 2011. A metadata file associated with this product is draft version 0.6.18

55



57



59