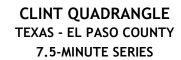
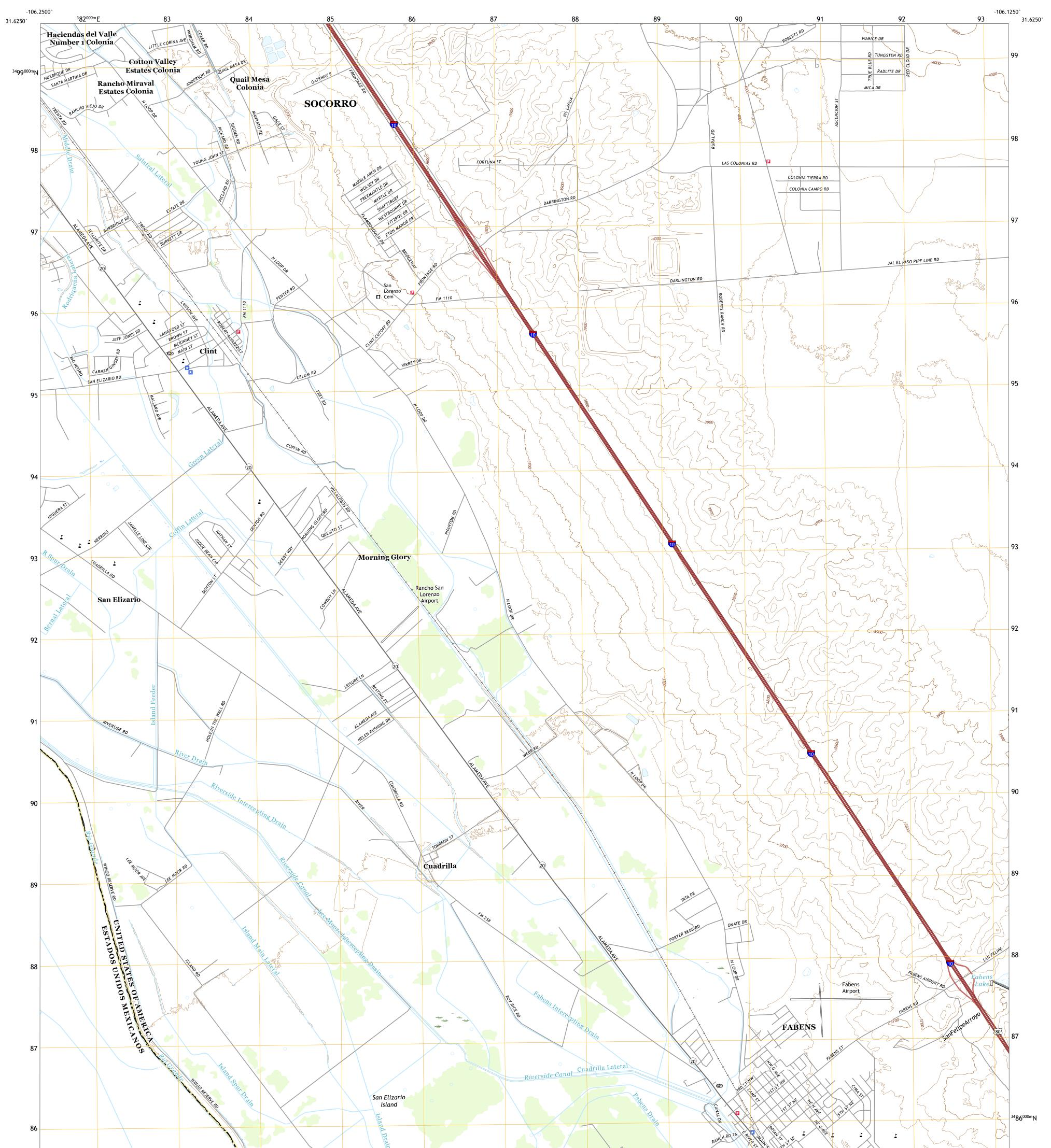


U.S. DEPARTMENT OF THE INTERIOR U.S. GEOLOGICAL SURVEY










Produced by the United States Geological Survey North American Datum of 1983 (NAD83) World Geodetic System of 1984 (WGS84). Projection and 1 000-meter grid:Universal Transverse Mercator, Zone 13R This map is not a legal document. Boundaries may be generalized for this map scale. Private lands within government reservations may not be shown. Obtain permission before entering private lands.

Imagery.....NAIP, August 2016 - November 2016Roads.....U.S.CensusBureau,2015 -2018Names.....GNIS, 1979 - 2018Hydrography.....NationalHydrographyDataset,2003Contours.....NationalElevationDataset,2016 -2016Boundaries.....Multiplesources;seemetadatafile2016 -2017Wetlands......FWSNationalWetlandsInventory1984



NSN. 7 6 4 3 0 1 6 3 9 5 5 8 8 NGA REF NO. USGSX24 K9201