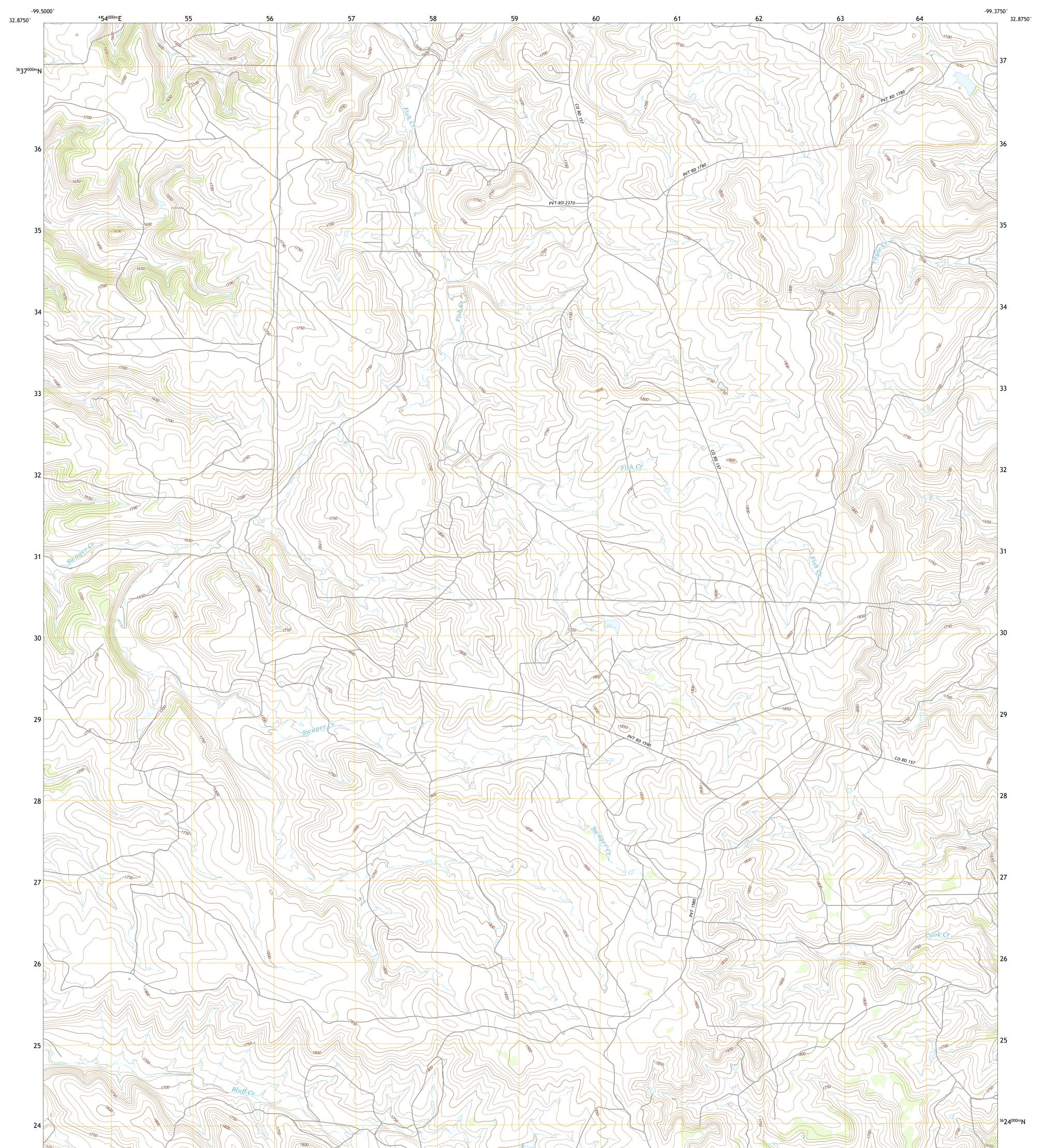
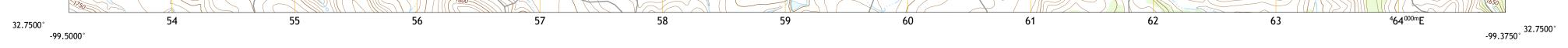


U.S. DEPARTMENT OF THE INTERIOR U.S. GEOLOGICAL SURVEY



COLLINS CREEK SW QUADRANGLE TEXAS - SHACKELFORD COUNTY 7.5-MINUTE SERIES





Produced by the United States Geological Survey North American Datum of 1983 (NAD83) World Geodetic System of 1984 (WGS84). Projection and 1 000-meter grid:Universal Transverse Mercator, Zone 14S This map is not a legal document. Boundaries may be generalized for this map scale. Private lands within government reservations may not be shown. Obtain permission before entering private lands.

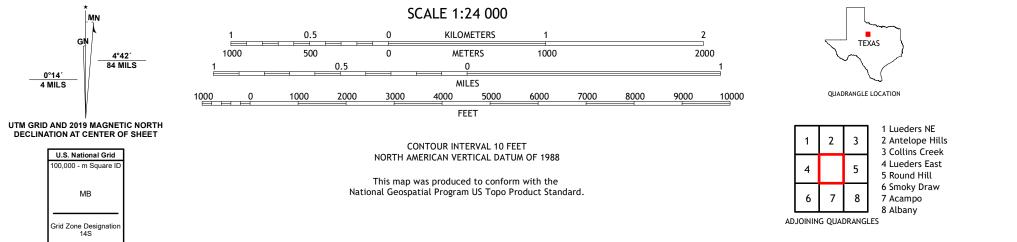
lmagery..... Roads..... Names.....NAIP, October 2016 - November 2016 U.S. Census Bureau, 2015GNIS, Not AvailableNational Hydrography Dataset, 2002 - 2018National Elevation Dataset, 2019Multiple sources; see metadata file 2019 - 2021 Hydrography..... Contours..... Boundaries.....Multip Wetlands.... ..FWS National Wetlands Inventory Not Available

MN

GN

MB

0°14′ 4 MILS





NSN. 7643016395603 NGA REF NO. U 8 G 8 X 2 4 K 9 6 0 3

