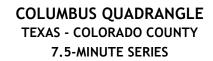
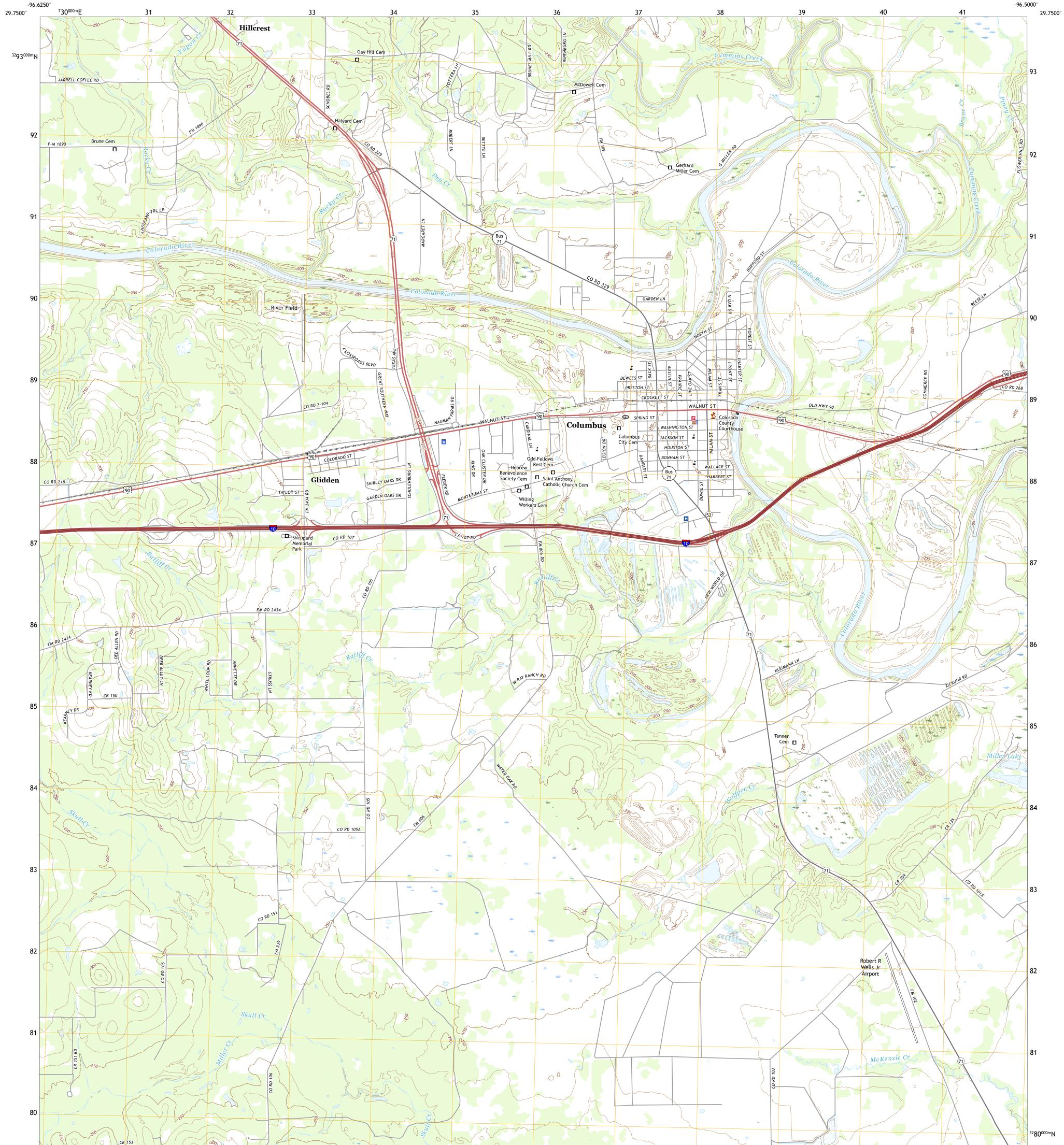



U.S. DEPARTMENT OF THE INTERIOR U.S. GEOLOGICAL SURVEY



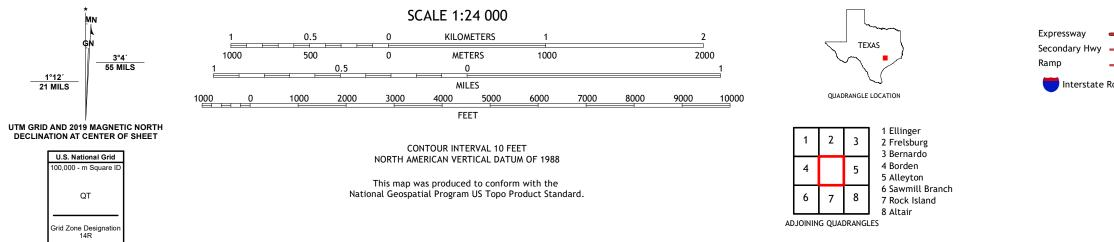






Produced by the United States Geological Survey North American Datum of 1983 (NAD83) World Geodetic System of 1984 (WGS84). Projection and 1 000-meter grid:Universal Transverse Mercator, Zone 14R This map is not a legal document. Boundaries may be generalized for this map scale. Private lands within government reservations may not be shown. Obtain permission before entering private lands.

Imagery.... Roads..... Names.....NAIP, September 2016 - November 2016 U.S. Census Bureau, 2015 - 2019GNIS, 1979 - 2022National Hydrography Dataset, 2000 - 2018National Elevation Dataset, 2019Multiple sources; see metadata file 2019 - 2021 Hydrography..... Contours.. Boundaries... ..FWS National Wetlands Inventory Not Available Wetlands...





COLUMBUS, TX

2022

