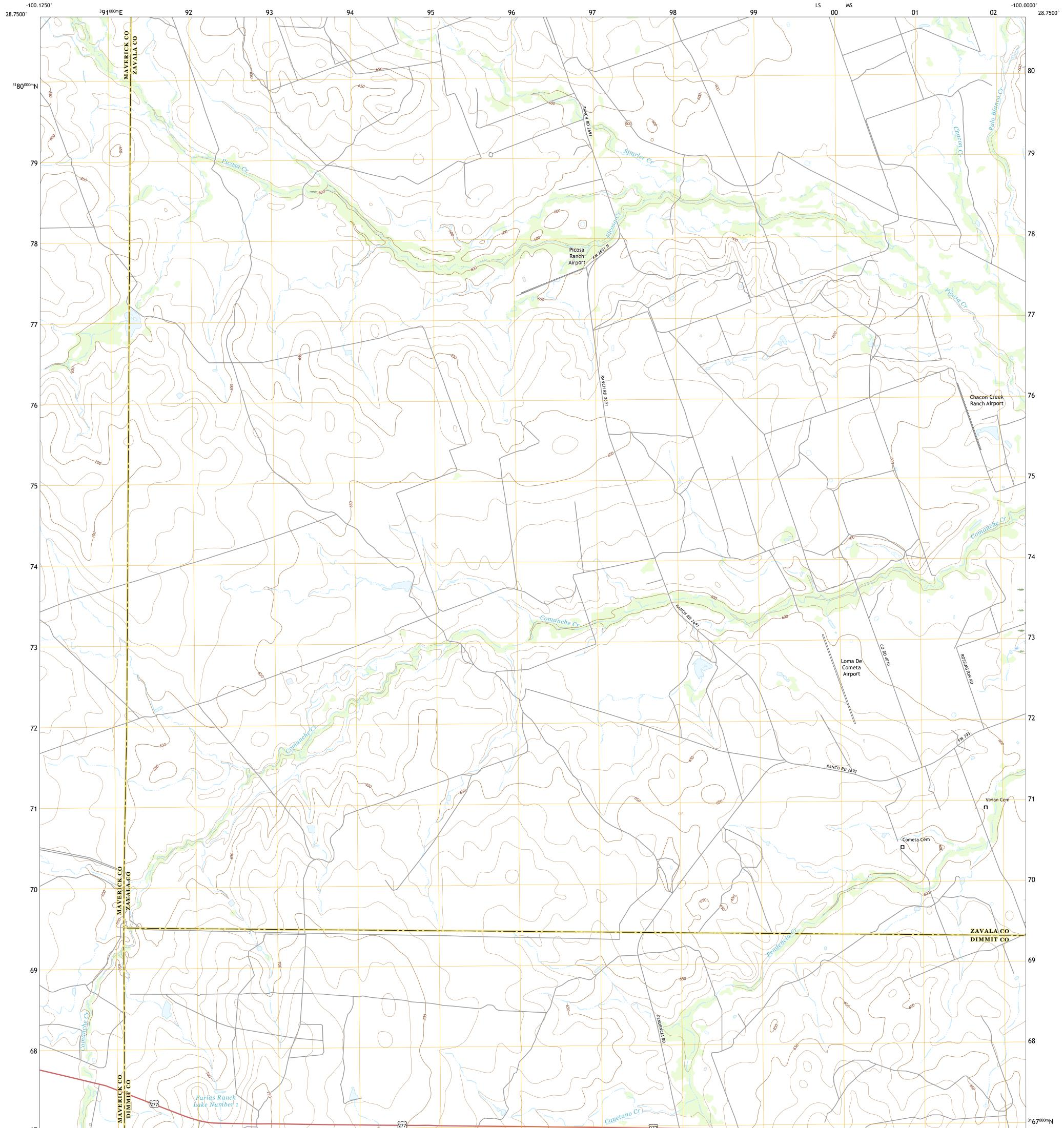



## U.S. DEPARTMENT OF THE INTERIOR U.S. GEOLOGICAL SURVEY



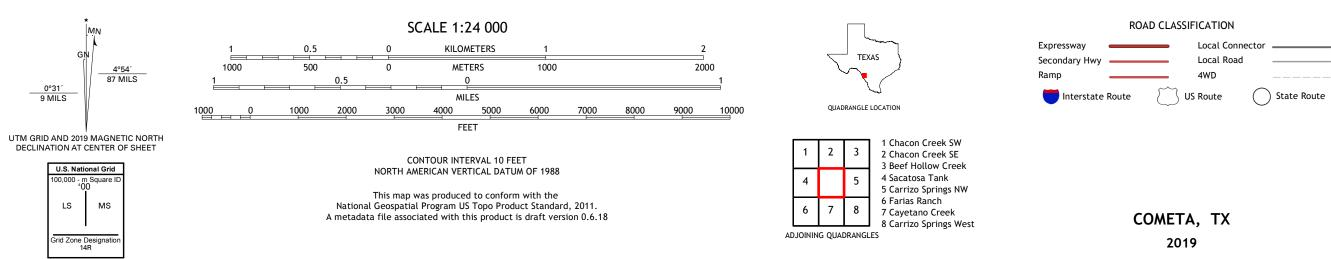
COMETA QUADRANGLE TEXAS 7.5-MINUTE SERIES





Produced by the United States Geological Survey North American Datum of 1983 (NAD83) World Geodetic System of 1984 (WGS84). Projection and 1 000-meter grid:Universal Transverse Mercator, Zone 14R This map is not a legal document. Boundaries may be generalized for this map scale. Private lands within government reservations may not be shown. Obtain permission before entering private lands.

Imagery... Roads..... Names..... ......NAIP, November 2016 - December 2016 U.S. Census Bureau, 2015 .....GNIS, 1979 - 2017 Hydrography...... Contours..... .....National Hydrography Dataset, 2002 - 2018 .....National Elevation Dataset, 2002 - 2005 ....Multiple sources; see metadata file 2016 - 2017 Boundaries... ..FWS National Wetlands Inventory 1983 - 1984 Wetlands...



NSN. 7643016395619 NGA REF NO. US GS X 24 K 9754

\_\_\_\_