


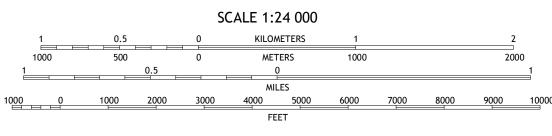
North American Datum of 1983 (NAD83) World Geodetic System of 1984 (WGS84). Projection and 1 000-meter grid:Universal Transverse Mercator, Zone 14R This map is not a legal document. Boundaries may be generalized for this map scale. Private lands within government reservations may not be shown. Obtain permission before entering private lands. Imagery.... Roads..... Names..... Hydrography..... Contours.... Boundaries....

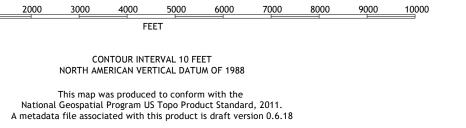
..FWS National Wetlands Inventory 1981 - 1983

Produced by the United States Geological Survey



Grid Zone Designation







ROAD CLASSIFICATION

US Route

4WD

Secondary Hwy —

Interstate Route

Ramp