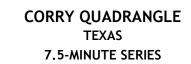
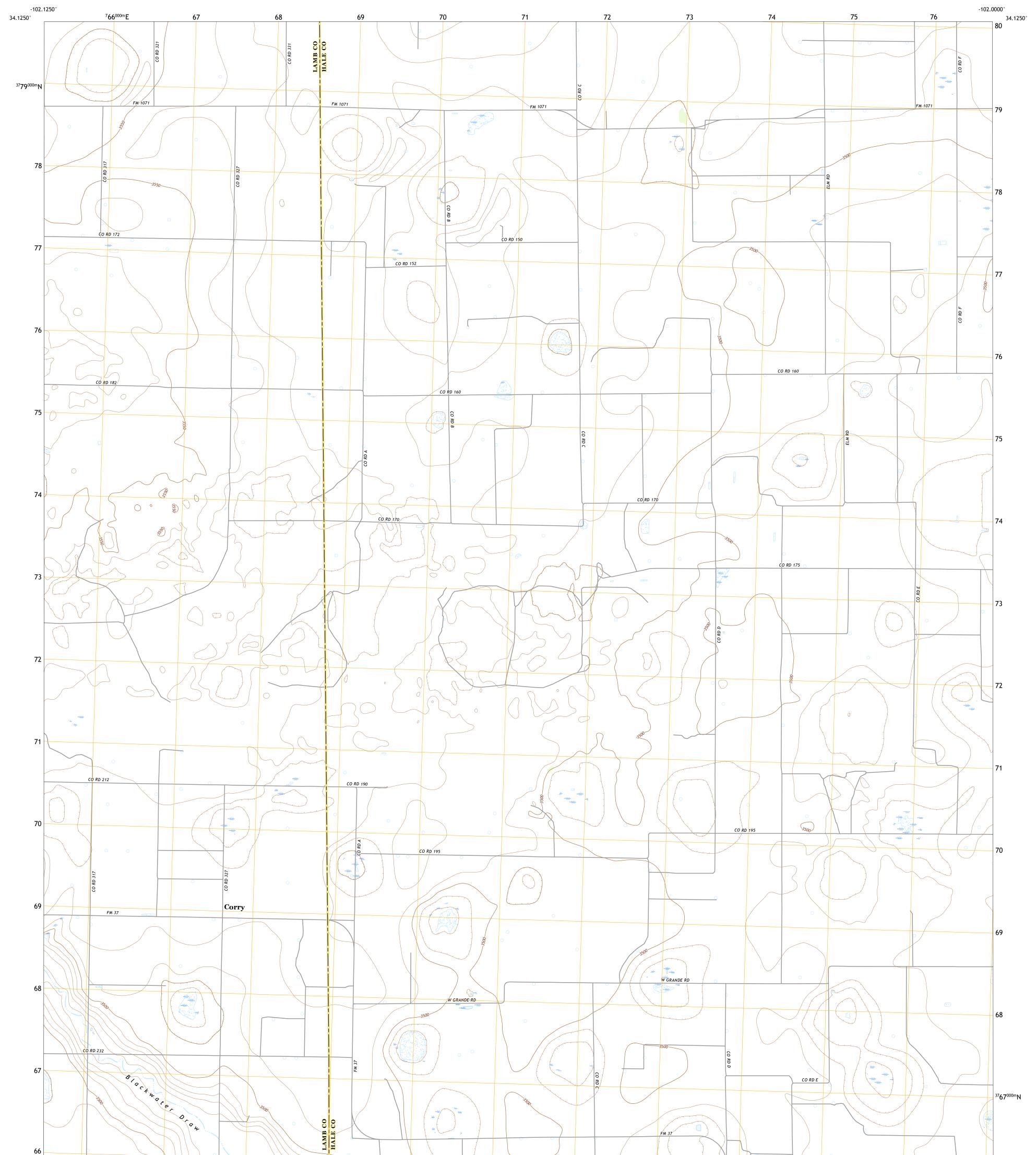


U.S. DEPARTMENT OF THE INTERIOR U.S. GEOLOGICAL SURVEY










Produced by the United States Geological Survey North American Datum of 1983 (NAD83) World Geodetic System of 1984 (WGS84). Projection and 1 000-meter grid:Universal Transverse Mercator, Zone 13S This map is not a legal document. Boundaries may be generalized for this map scale. Private lands within government reservations may not be shown. Obtain permission before entering private lands.

.....NAIP, October 2016 - November 2016 U.S. Census Bureau, 2015GNIS, 1979 - 2015National Hydrography Dataset, 2003 - 2018National Elevation Dataset, 2007Multiple sources; see metadata file 2016 - 2017 Imagery... Roads..... Names..... Hydrography...... Contours..... Boundaries... ..FWS National Wetlands Inventory 2003 - 2005 Wetlands...



NSN. 7 6 4 3 0 1 6 3 9 5 6 6 4 NGA REF NO. US GS X 2 4 K 1 0 2 0 5

State Route