
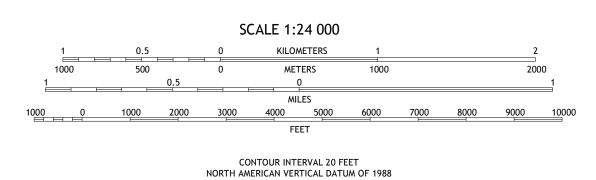


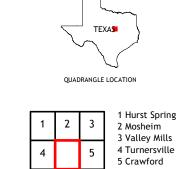
-97.6250°



Grid Zone Designation



This map was produced to conform with the National Geospatial Program US Topo Product Standard, 2011. A metadata file associated with this product is draft version 0.6.18



ADJOINING QUADRANGLES

6 Gatesville East 7 Oglesby

8 McGregor



-97.5000°