


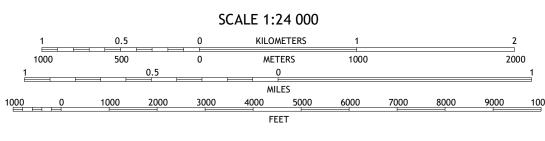
..FWS National Wetlands Inventory Not Available

33.8750°



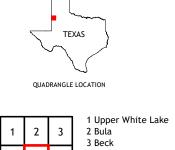
GT

Grid Zone Designation



CONTOUR INTERVAL 5 FEET
NORTH AMERICAN VERTICAL DATUM OF 1988

This map was produced to conform with the National Geospatial Program US Topo Product Standard.



ADJOINING QUADRANGLES

4 Enochs 5 Pep 6 Morton 7 Whiteface NW

8 Pettit



33.8750°