
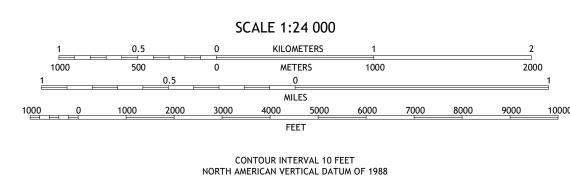


77

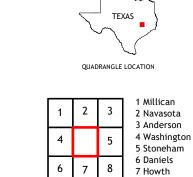
30.2500°

-96.1250°





This map was produced to conform with the National Geospatial Program US Topo Product Standard.



ADJOINING QUADRANGLES

8 Waller NW



<sup>7</sup>88<sup>000m</sup>E

-96.0000° 30.2500°