
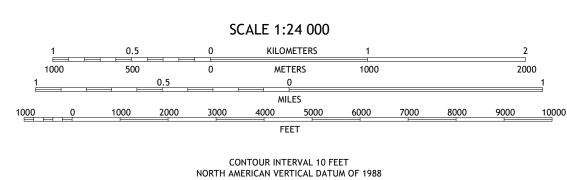


..FWS National Wetlands Inventory Not Available

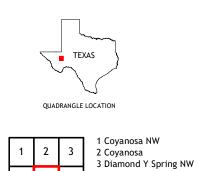


FQ

Grid Zone Designation



This map was produced to conform with the National Geospatial Program US Topo Product Standard.



ADJOINING QUADRANGLES

4 Coyanosa SW 5 Diamond Y Spring

7 8 6 Belding NW 7 Belding NE 8 Fort Stockton West

