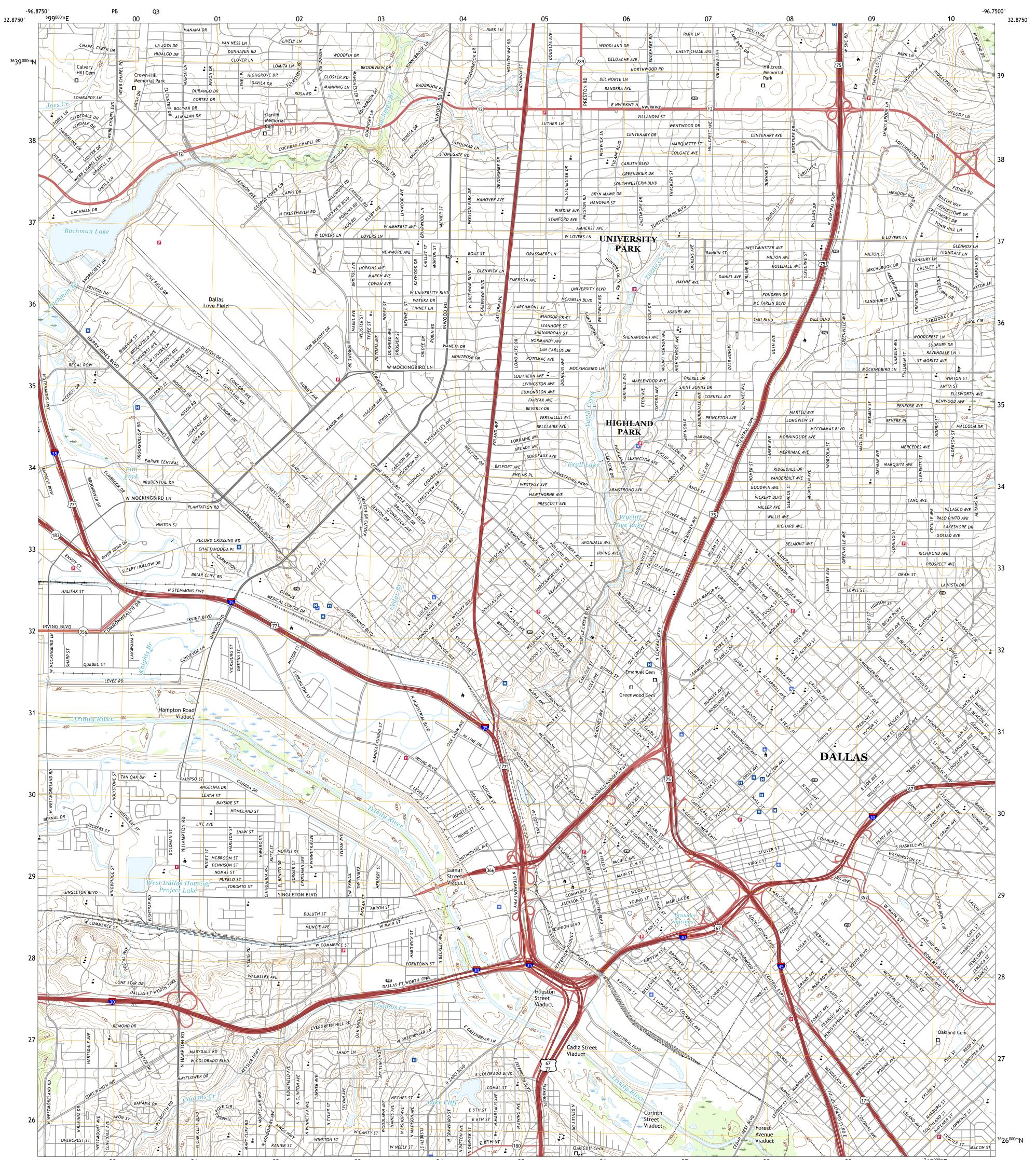
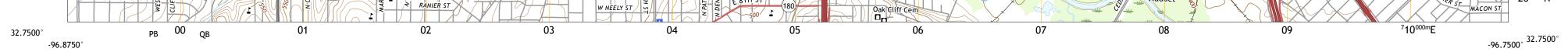


U.S. DEPARTMENT OF THE INTERIOR **U.S. GEOLOGICAL SURVEY**




DALLAS QUADRANGLE **TEXAS - DALLAS COUNTY** 7.5-MINUTE SERIES





Produced by the United States Geological Survey North American Datum of 1983 (NAD83) World Geodetic System of 1984 (WGS84). Projection and 1 000-meter grid: Universal Transverse Mercator, Zone 14S This map is not a legal document. Boundaries may be generalized for this map scale. Private lands within government reservations may not be shown. Obtain permission before entering private lands.

Imagery.. ...NAIP, September 2016 - November 2016 U.S. Census Bureau, 2015 -......GNIS, 1979 -2018 - 2018 Roads. Names.... 2002 2003 2017 Hydrography..... Hydrography Dataset, ..National Contours.. ..National Elevation Dataset, sources; see metadata file 2016 Boundaries... ...Multiple 1982 Wetlands. ..FWS National Wetlands Inventory



State Route