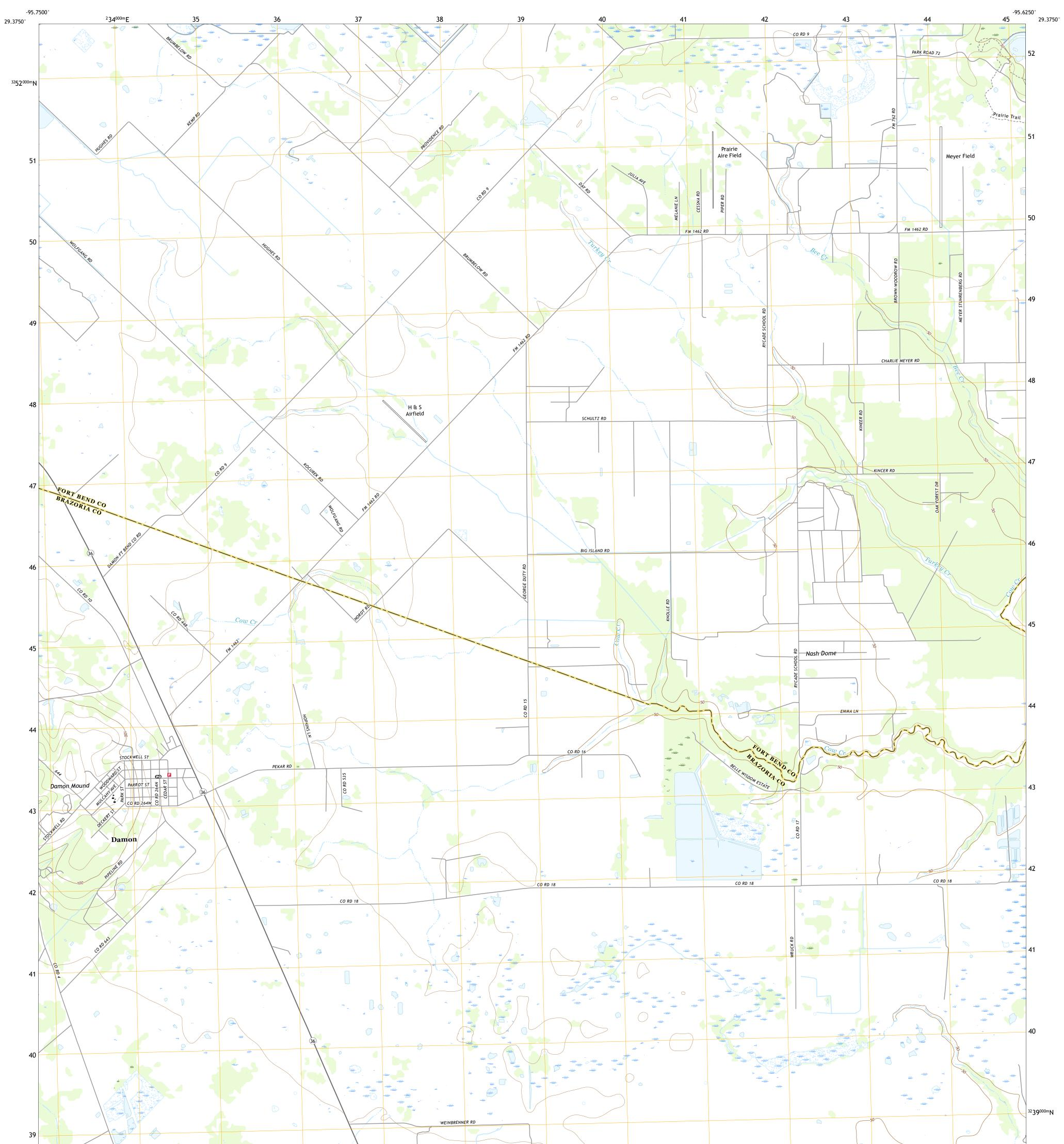



U.S. DEPARTMENT OF THE INTERIOR U.S. GEOLOGICAL SURVEY




DAMON QUADRANGLE TEXAS 7.5-MINUTE SERIES





Produced by the United States Geological Survey North American Datum of 1983 (NAD83) World Geodetic System of 1984 (WGS84). Projection and 1 000-meter grid:Universal Transverse Mercator, Zone 15R This map is not a legal document. Boundaries may be generalized for this map scale. Private lands within government reservations may not be shown. Obtain permission before entering private lands.

.....NAIP, October 2016 - November 2016 U.S. Census Bureau, 2015GNIS, 1979 - 2018National Hydrography Dataset, 2002 - 2018National Elevation Dataset, 2008Multiple sources; see metadata file 2016 - 2017 Imagery.... Roads..... Names..... Hydrography..... Contours.... Boundaries.... ..FWS National Wetlands 1992 Wetlands... Inventory



Local Connector Local Road ____ 4WD US Route State Route

DAMON, TX