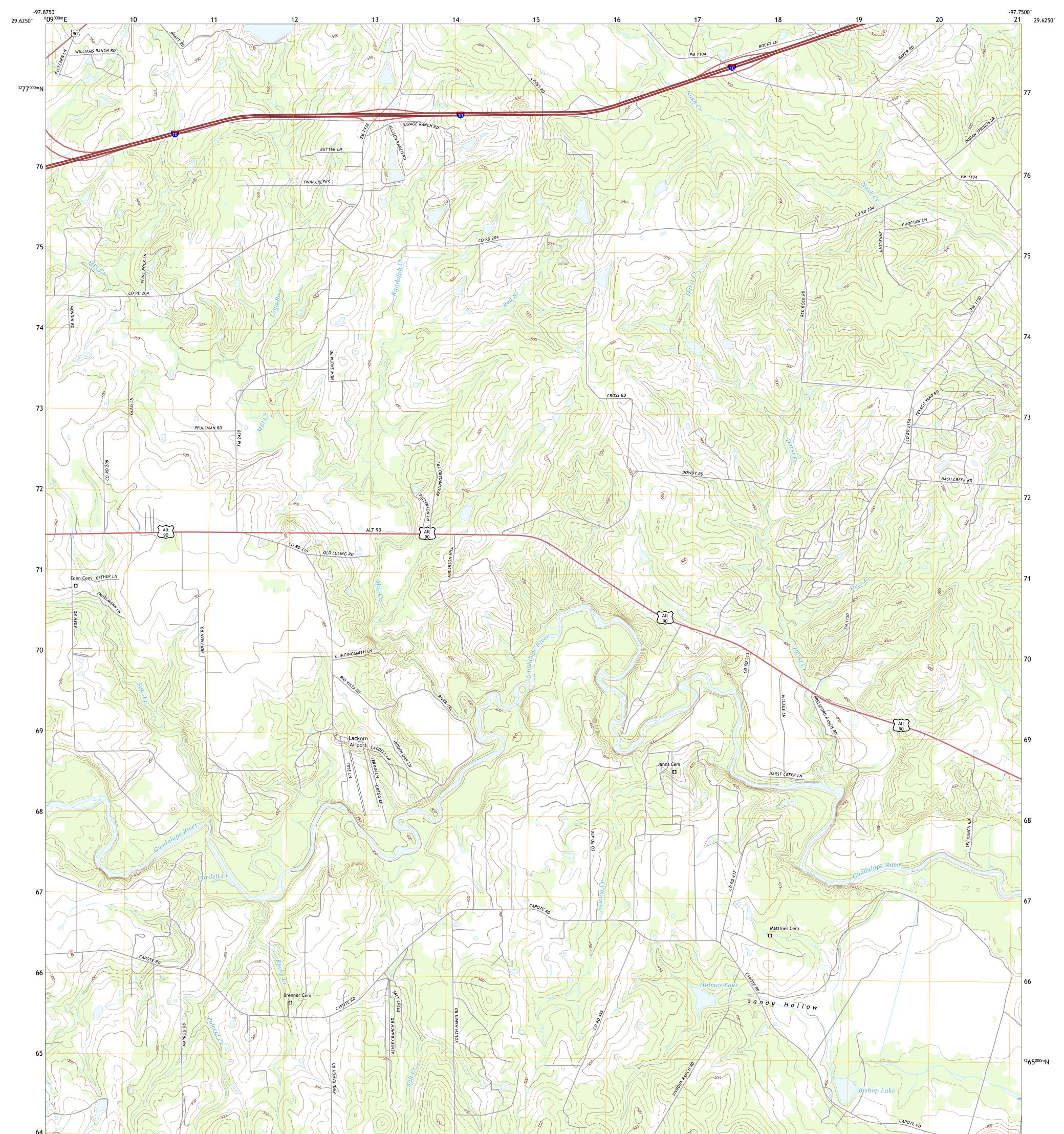



## U.S. DEPARTMENT OF THE INTERIOR U.S. GEOLOGICAL SURVEY









Produced by the United States Geological Survey North American Datum of 1983 (NAD83) World Geodetic System of 1984 (WGS84). Projection and 1 000-meter grid:Universal Transverse Mercator, Zone 14R This map is not a legal document. Boundaries may be generalized for this map scale. Private lands within government reservations may not be shown. Obtain permission before entering private lands.

 Imagery......NAIP, September 2016 - November 2016

 Roads......U.S.
 Census
 Bureau,
 2015


 Names......GNIS, 1979 - 2018

 Hydrography.....National
 Hydrography
 2018

 Contours....National
 Elevation
 Dataset,
 2004

 Boundaries.....Multiple
 sources;
 see
 metadata
 file
 2016 - 2017

 Wetlands......FWS
 National
 Wetlands
 Inventory
 2003 - 2005



## NSN. 7 6 4 3 0 1 6 3 9 5 7 8 2 NGA REF NO. US GS X 2 4 K 1 1 3 8 5