




Wetlands

Produced by the United States Geological Survey

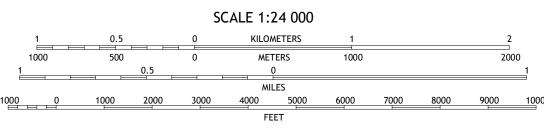
Boundaries...

Wetlands...



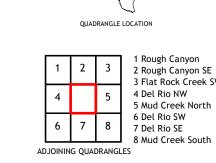
LT

Grid Zone Designation



CONTOUR INTERVAL 10 FEET NORTH AMERICAN VERTICAL DATUM OF 1988

This map was produced to conform with the National Geospatial Program US Topo Product Standard, 2011. A metadata file associated with this product is draft version 0.6.18



ROAD CLASSIFICATION

US Route

Secondary Hwy -

Local Connector ———

State Route

Local Road

4WD