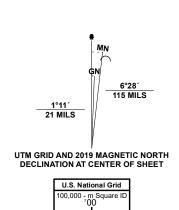


..FWS National Wetlands Inventory Not Available

-102.8750°

Wetlands...

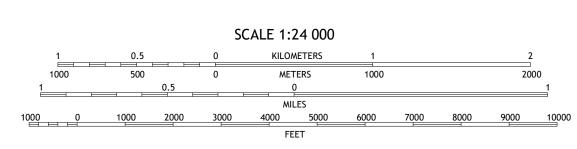
33.0000°



FS

Grid Zone Designati 13S

GS

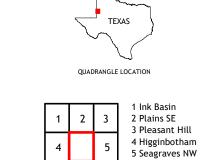


CONTOUR INTERVAL 5 FEET

NORTH AMERICAN VERTICAL DATUM OF 1988

This map was produced to conform with the

National Geospatial Program US Topo Product Standard.



ADJOINING QUADRANGLES

6 Denver City SW 7 Denver City SE

8 Seagraves SW



-102.7500°

33.0000°