


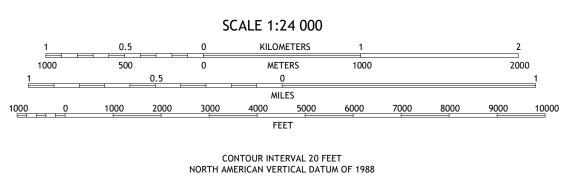
..FWS National Wetlands Inventory Not Available



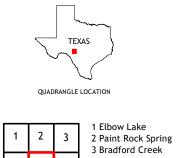
MU

LU

Grid Zone Designation



This map was produced to conform with the National Geospatial Program US Topo Product Standard.



7 8 6 Cub Lake 7 Hackberry

ADJOINING QUADRANGLES

4 Rocksprings 5 Earwood Creek SW

8 Joy Hollow

