



Imagery. Roads

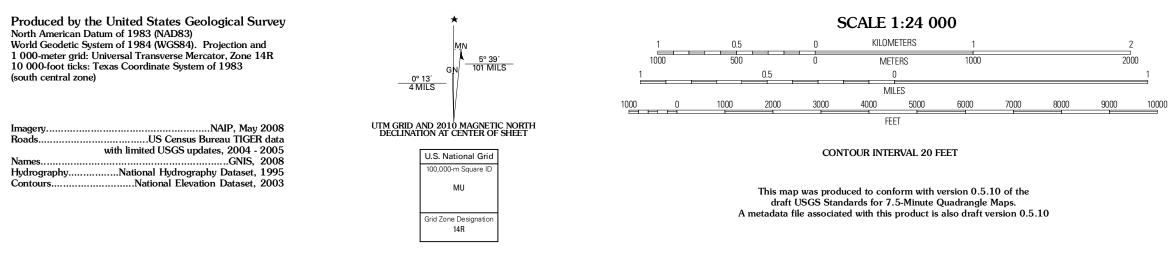
Names..... Hydrography....

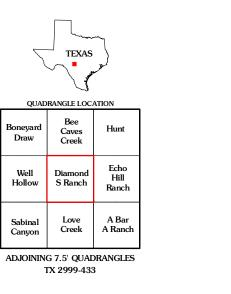
Contours.....


27'30"

25'

99°22'30"







## DIAMOND S RANCH, TX

2010