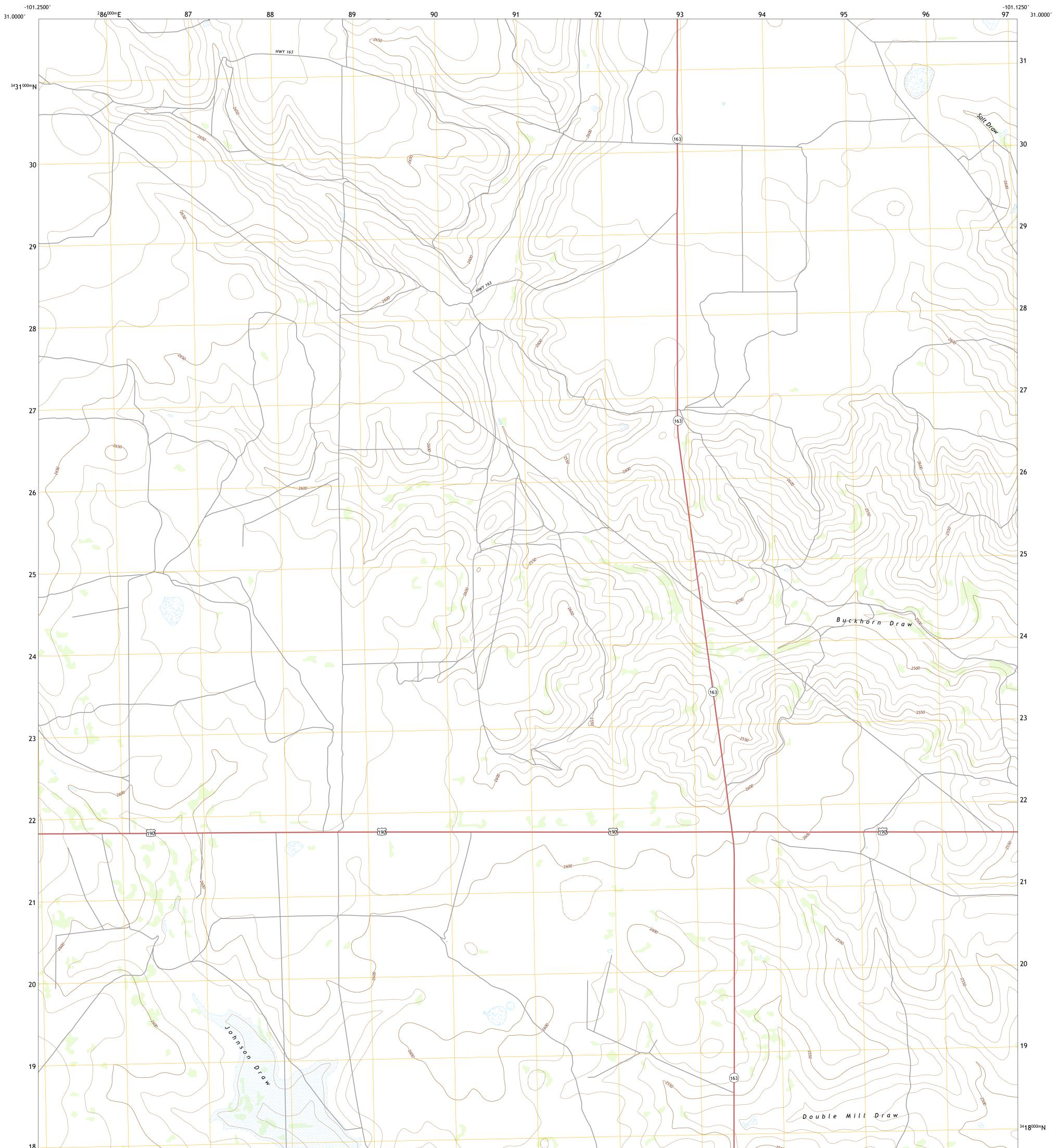



## U.S. DEPARTMENT OF THE INTERIOR U.S. GEOLOGICAL SURVEY



DOUBLE MILL DRAW NW QUADRANGLE TEXAS - CROCKETT COUNTY 7.5-MINUTE SERIES





Produced by the United States Geological Survey North American Datum of 1983 (NAD83) World Geodetic System of 1984 (WGS84). Projection and 1 000-meter grid:Universal Transverse Mercator, Zone 14R This map is not a legal document. Boundaries may be generalized for this map scale. Private lands within government reservations may not be shown. Obtain permission before entering private lands.

 Imagery......NAIP, October 2016 - November 2016

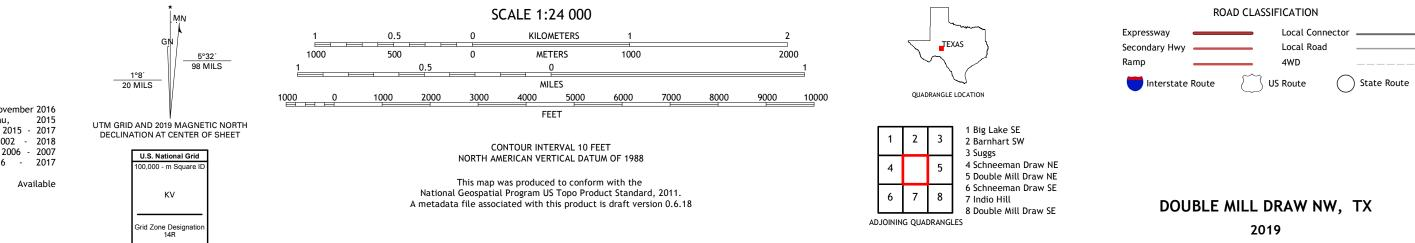
 Roads.....U.S.
 Census
 Bureau,
 2015

 Names.....GNIS, 2015 - 2017

 Hydrography....National
 Hydrography
 Dataset,
 2002 - 2018

 Contours.....National
 Elevation
 Dataset,
 2006 - 2007

 Boundaries.....FWS
 National
 Wetlands
 Inventory
 Not



## NSN. 7643016395913 NGA REF NO. US GS X 24 K 12631