

0°37′ 11 MILS

LE

Grid Zone Designation 14S

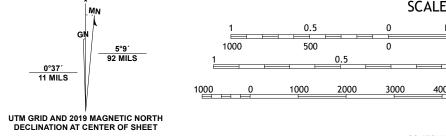
ME

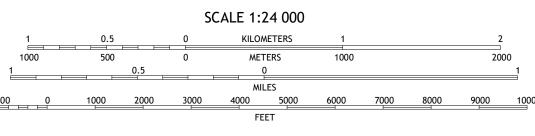
This map is not a legal document. Boundaries may be

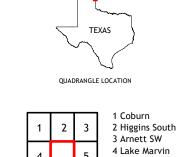
entering private lands.

Imagery.... Roads..... Names.....

generalized for this map scale. Private lands within government reservations may not be shown. Obtain permission before







ADJOINING QUADRANGLES

5 Antelope Hills

8 Durham

6 Blue Ridge School 7 Gem

