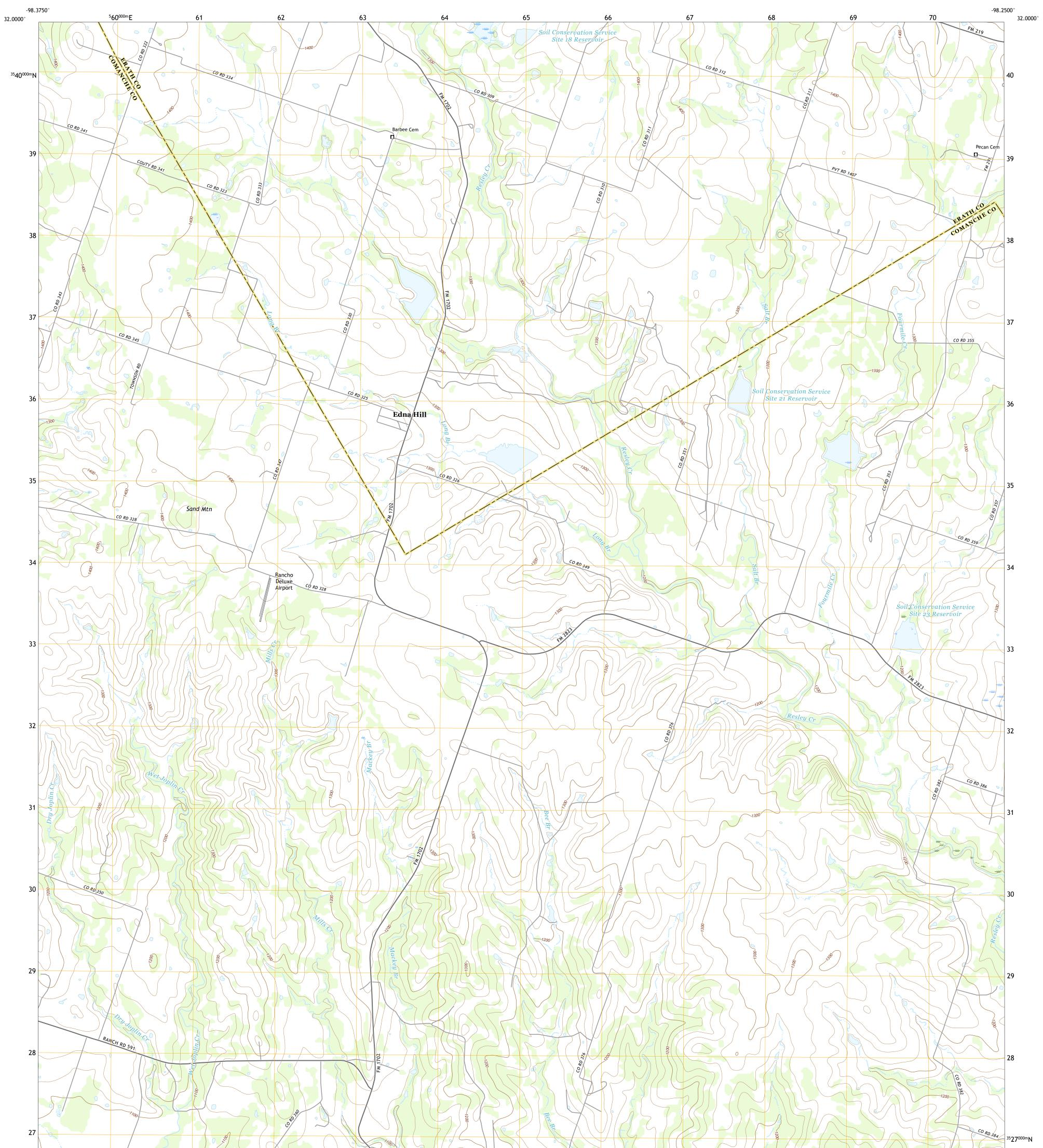
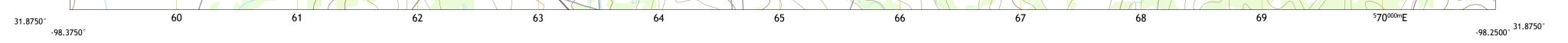


## U.S. DEPARTMENT OF THE INTERIOR U.S. GEOLOGICAL SURVEY



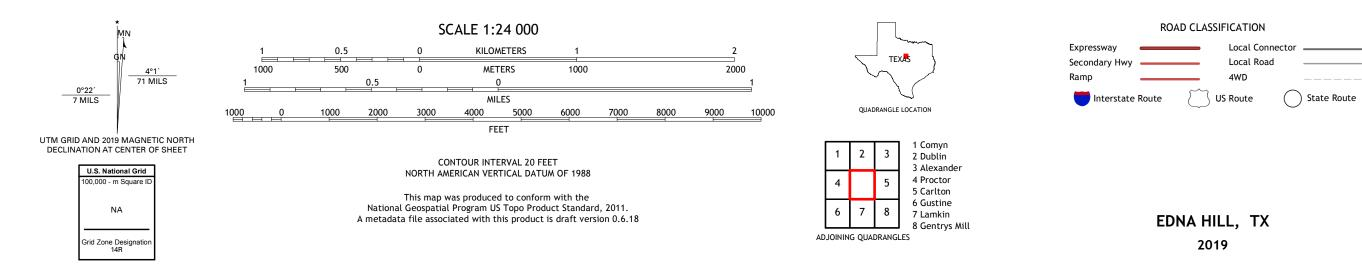
EDNA HILL QUADRANGLE TEXAS 7.5-MINUTE SERIES





Produced by the United States Geological Survey North American Datum of 1983 (NAD83) World Geodetic System of 1984 (WGS84). Projection and 1 000-meter grid:Universal Transverse Mercator, Zone 14R This map is not a legal document. Boundaries may be generalized for this map scale. Private lands within government reservations may not be shown. Obtain permission before entering private lands.

.....NAIP, August 2016 - November 2016 ......U.S. Census Bureau, 2015 - 2018 ......GNIS, 1979 - 2000 ......National Hydrography Dataset, 2002 - 2018 .....National Elevation Dataset, 2004 .....Multiple sources; see metadata file 2016 - 2017 Imagery... Roads..... Names..... Hydrography..... Contours.. Boundaries... 1983 Wetlands... ..FWS National Wetlands Inventory





\_\_\_\_