




Wetlands

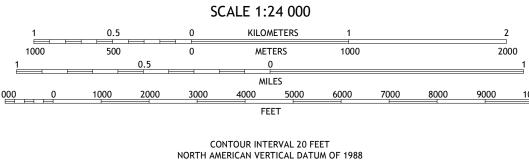
Produced by the United States Geological Survey

Boundaries...

Wetlands..



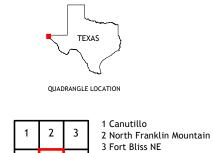
Grid Zone Designati 13R



This map was produced to conform with the

National Geospatial Program US Topo Product Standard, 2011.

A metadata file associated with this product is draft version 0.6.18

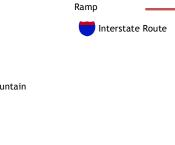


ADJOINING QUADRANGLES

4 Smeltertown 5 Fort Bliss SE

6 Ysleta NW

7 Ysleta



Secondary Hwy

ROAD CLASSIFICATION

US Route

Local Connector ——

State Route

Local Road

4WD