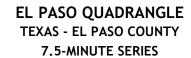
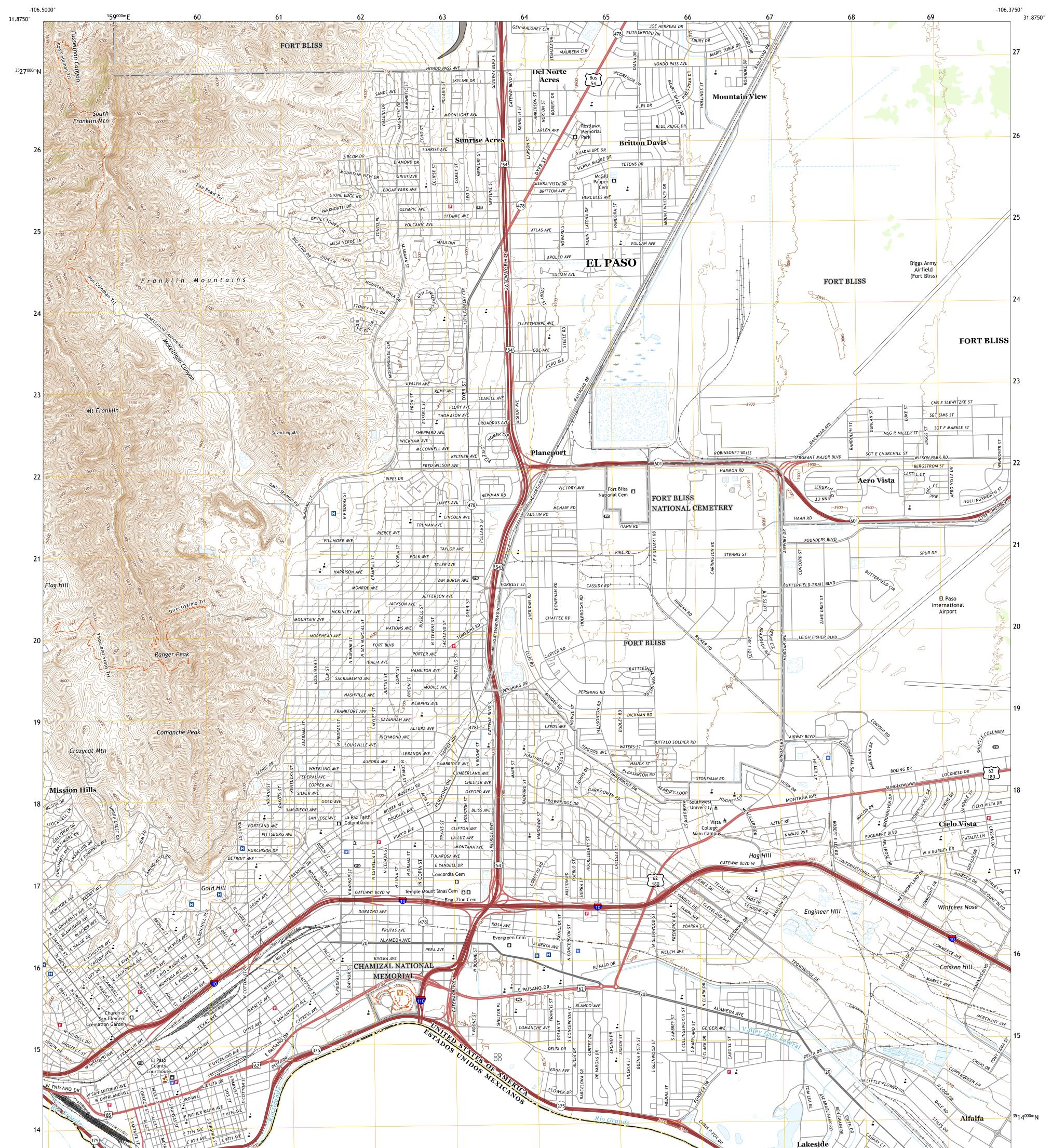



U.S. DEPARTMENT OF THE INTERIOR U.S. GEOLOGICAL SURVEY

The National Map US Topo







Produced by the United States Geological Survey North American Datum of 1983 (NAD83) World Geodetic System of 1984 (WGS84). Projection and 1 000-meter grid:Universal Transverse Mercator, Zone 13R This map is not a legal document. Boundaries may be generalized for this map scale. Private lands within government reservations may not be shown. Obtain permission before entering private lands.

Imagery......NAIP, August 2016 - November 2016Roads.....U.S. CensusBureau, 2015 - 2021Names......GNIS, 1979 - 2021Hydrography....National Hydrography Dataset, 2003 - 2018Contours.....National Elevation Dataset, 2016Boundaries.....Multiple sources; see metadata file 2013 - 2021Wetlands.....FWSNational WetlandsInventoryNotAvailable

