


Wetlands Inventory Not Available

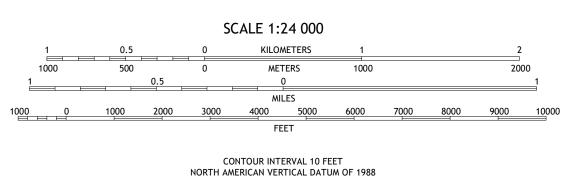
Produced by the United States Geological Survey



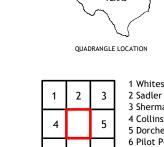
QC

PC

Grid Zone Designation



This map was produced to conform with the National Geospatial Program US Topo Product Standard.



ADJOINING QUADRANGLES

ROAD CLASSIFICATION

US Route

Secondary Hwy

Interstate Route

Ramp

Local Road

4WD